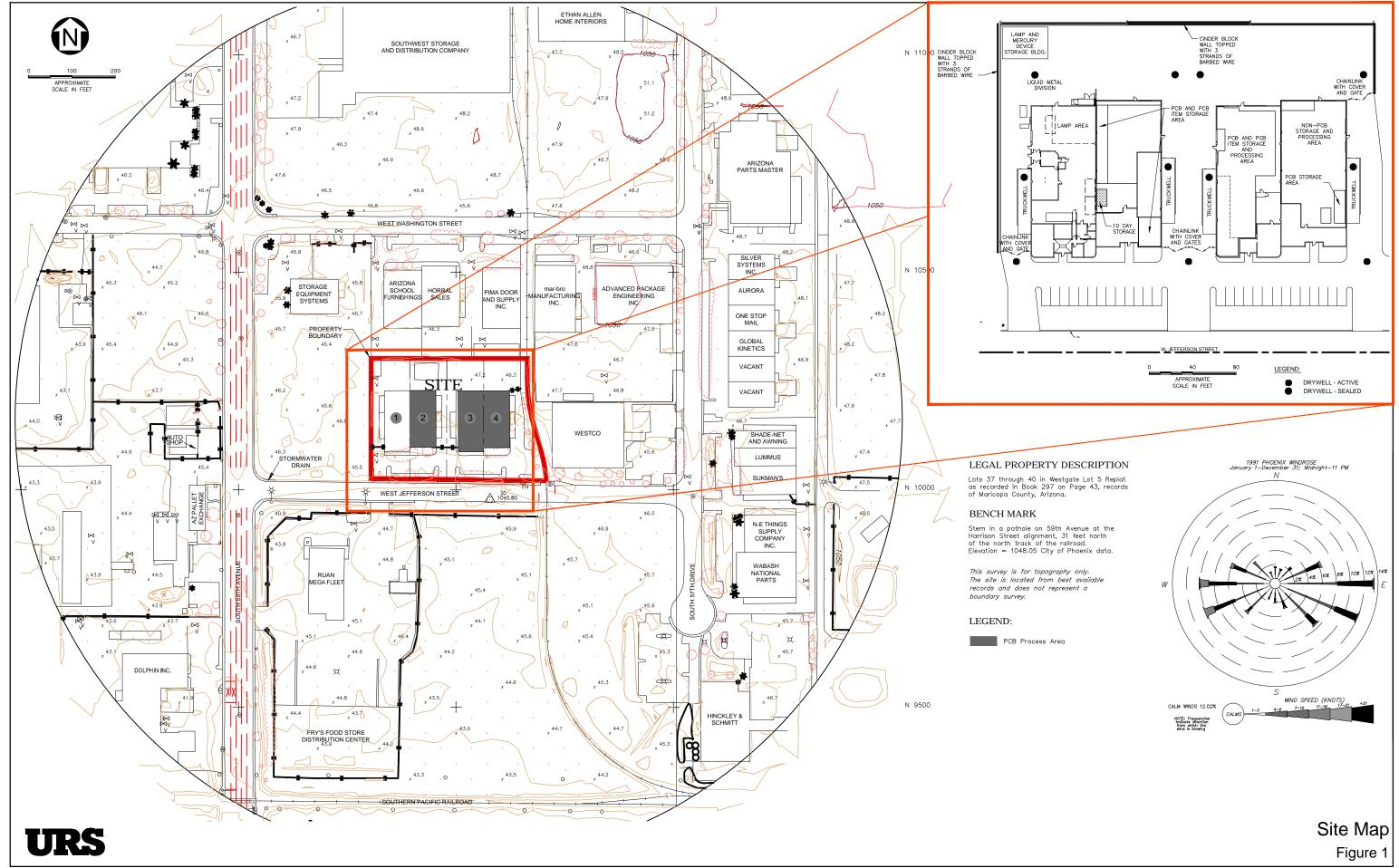
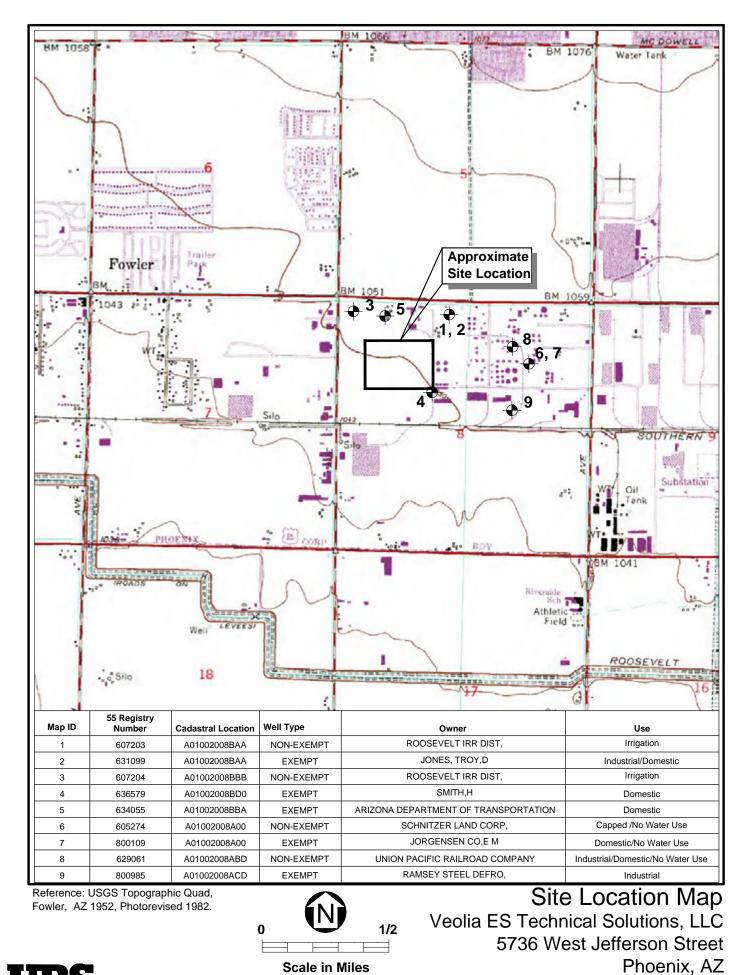
FIGURES



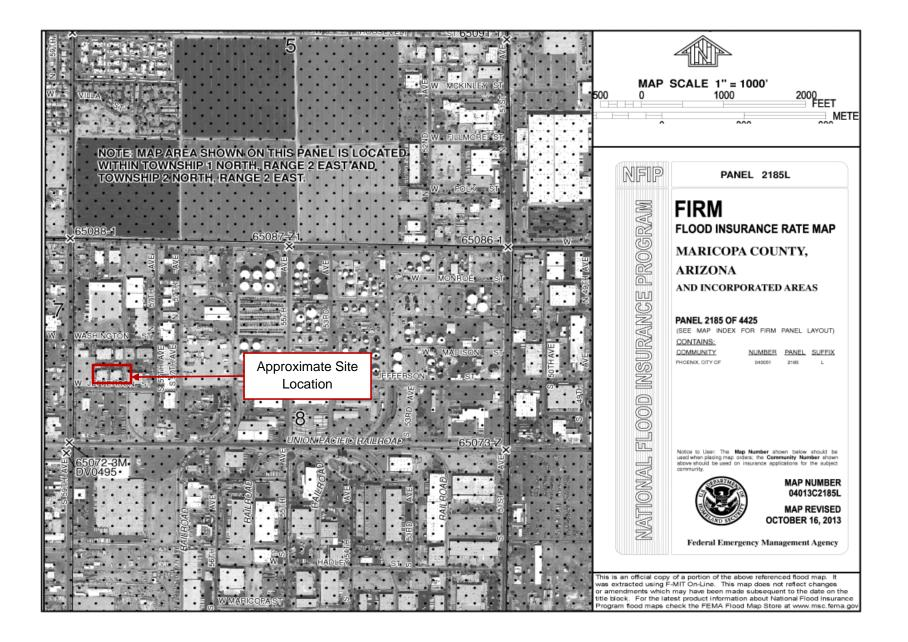


URS

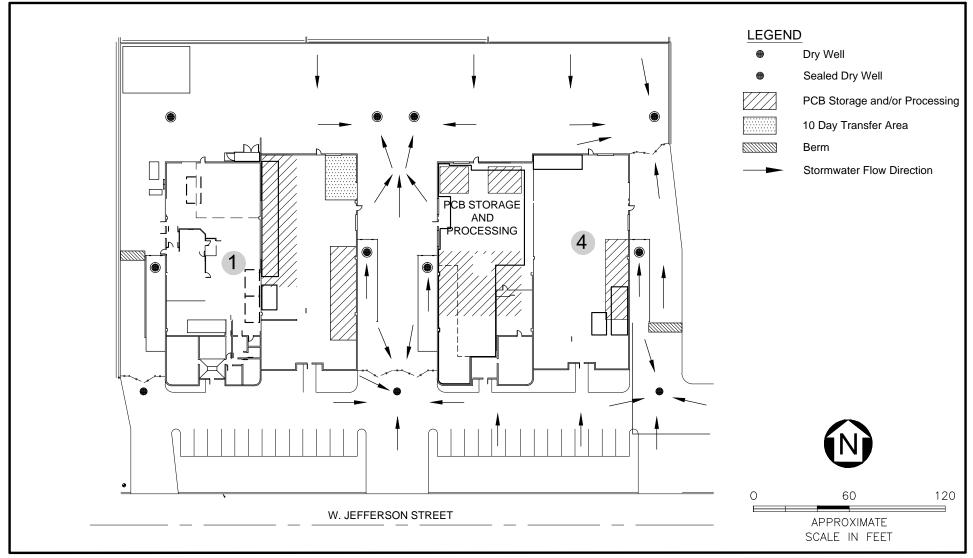
P:\WR_S\Veolia\23446814_2014_Permi-_Renewal_Updar _SPCC\5_0_Technical\5_6_CADD\-igures\ A20875.dwg

Figure 2

Scale in Miles



Floodplain Map Veolia ES Technical Solutions, LLC 5736 W. Jefferson Street Phoenix, Arizona Figure 3

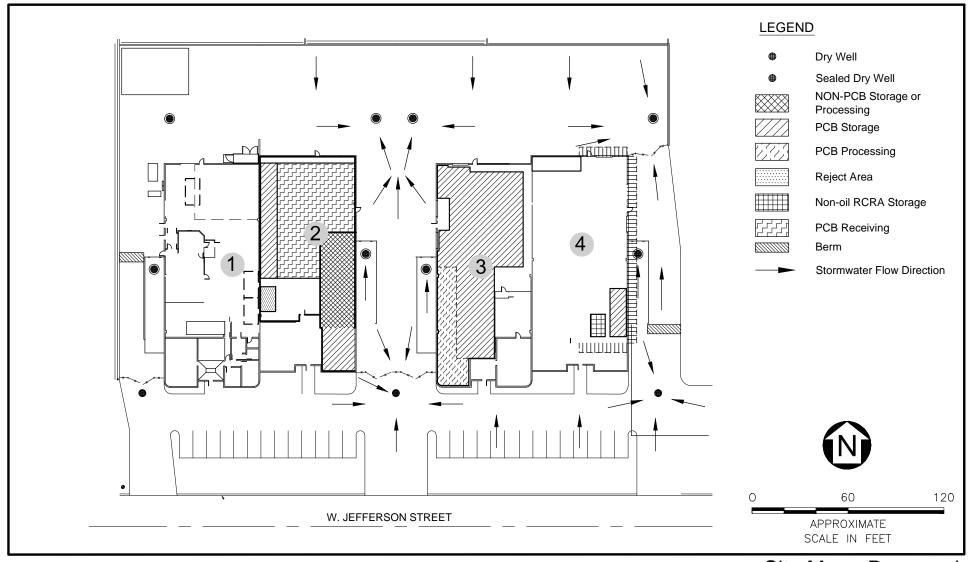


Site Map - Historic Veolia ES Technology Solutions, LLC 5736 West Jefferson Street Phoenix, AZ

P:\WR_S\Veolia\23446814_2014_Permi-_Renewal_Upda-_SPCC\5_0_Technical\5_6_CADD\-igures\ A20876.dwg - b 11,2015 3:32pm

С

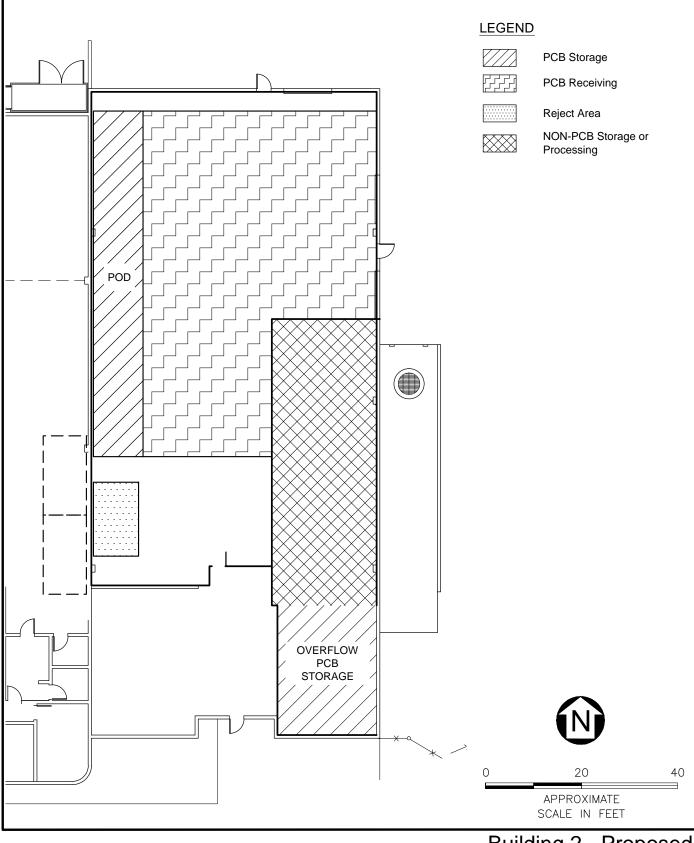
Figure 4



Site Map - Proposed Veolia ES Technology Solutions, LLC 5736 West Jefferson Street Phoenix, AZ



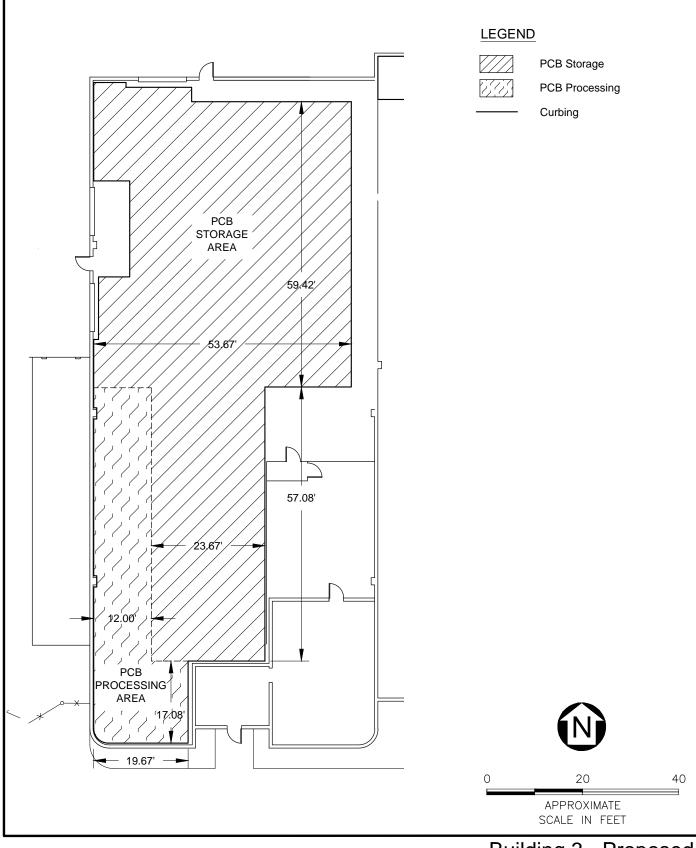
Figure 5



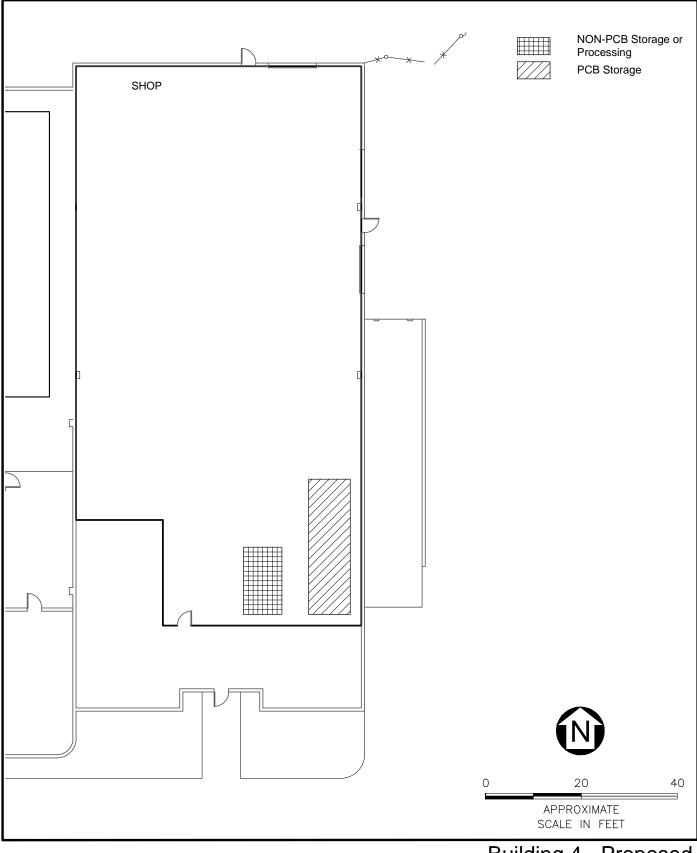
Building 2 - Proposed Veolia ES Technology Solutions, LLC 5736 West Jefferson Street Phoenix, AZ

 Figure 6

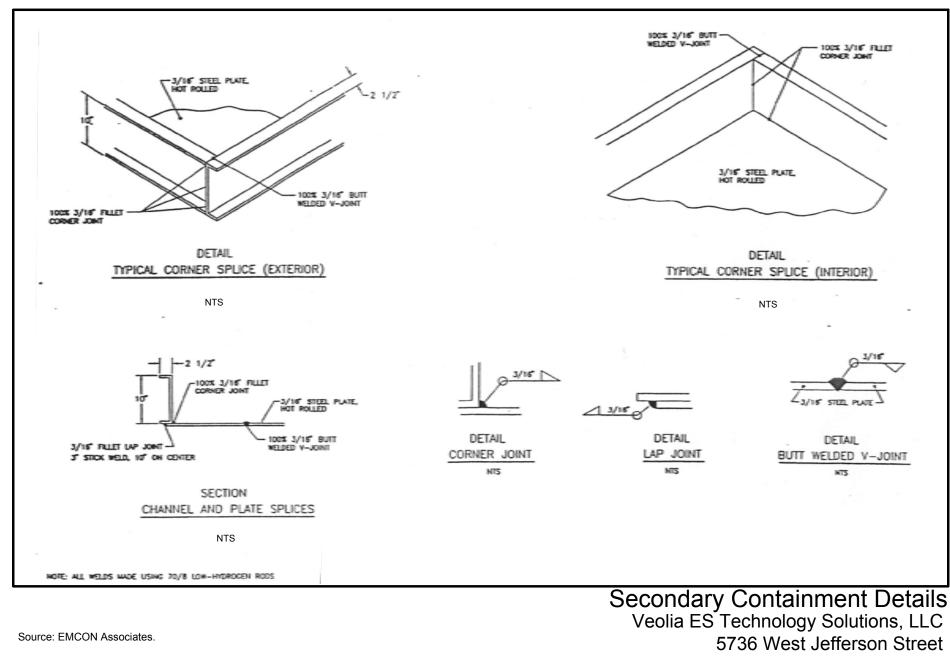
 P:\WR-. \Veolia\23446814_2014_Permit__senewal_Updat.
 SPCC\5_0_Technical\5_6_CADD\-iaures_A20878.dwa = -.b_11.2015_3:37pm



Building 3 - Proposed Veolia ES Technology Solutions, LLC 5736 West Jefferson Street Phoenix, AZ



Building 4 - Proposed Veolia ES Technology Solutions, LLC 5736 West Jefferson Street Phoenix, AZ



Phoenix, AZ

С