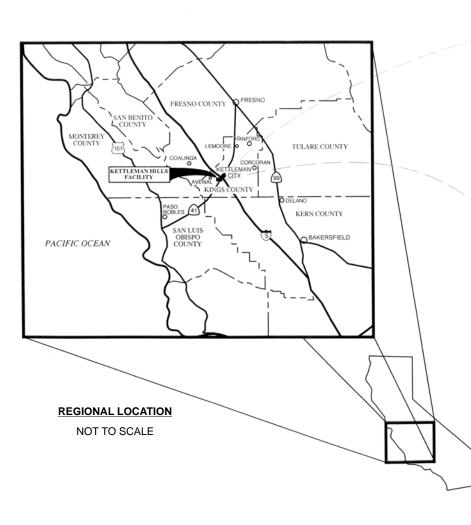


## Chemical Waste Management, Kettleman Hills Facility B-18 Landfill Expansion Project

Biological Assessment July 2011 Revision

**Figures**, Maps

DOCUMENT ARCHIVE ◄ EP SN






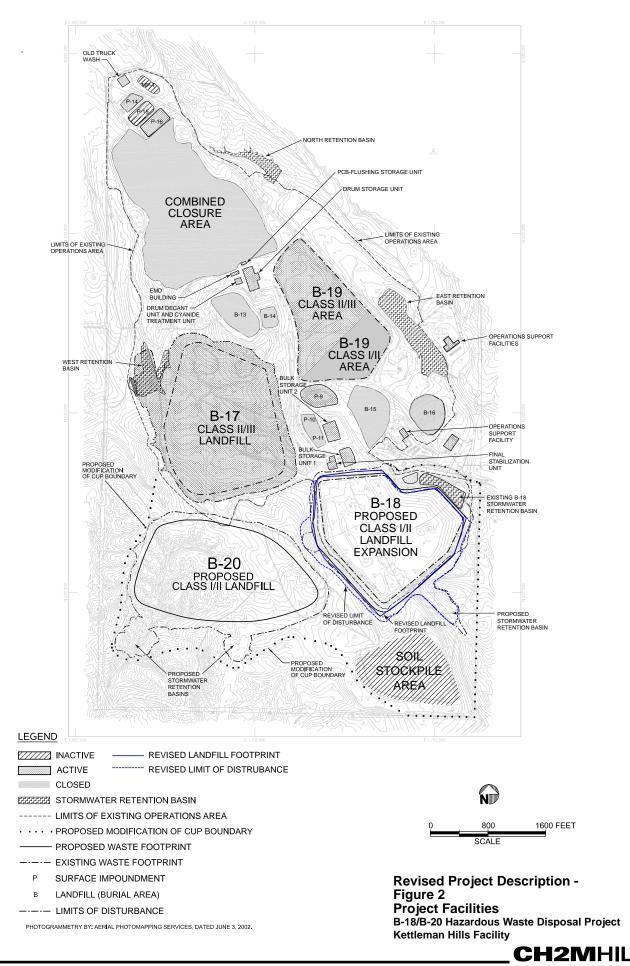
PROJECT LOCATION

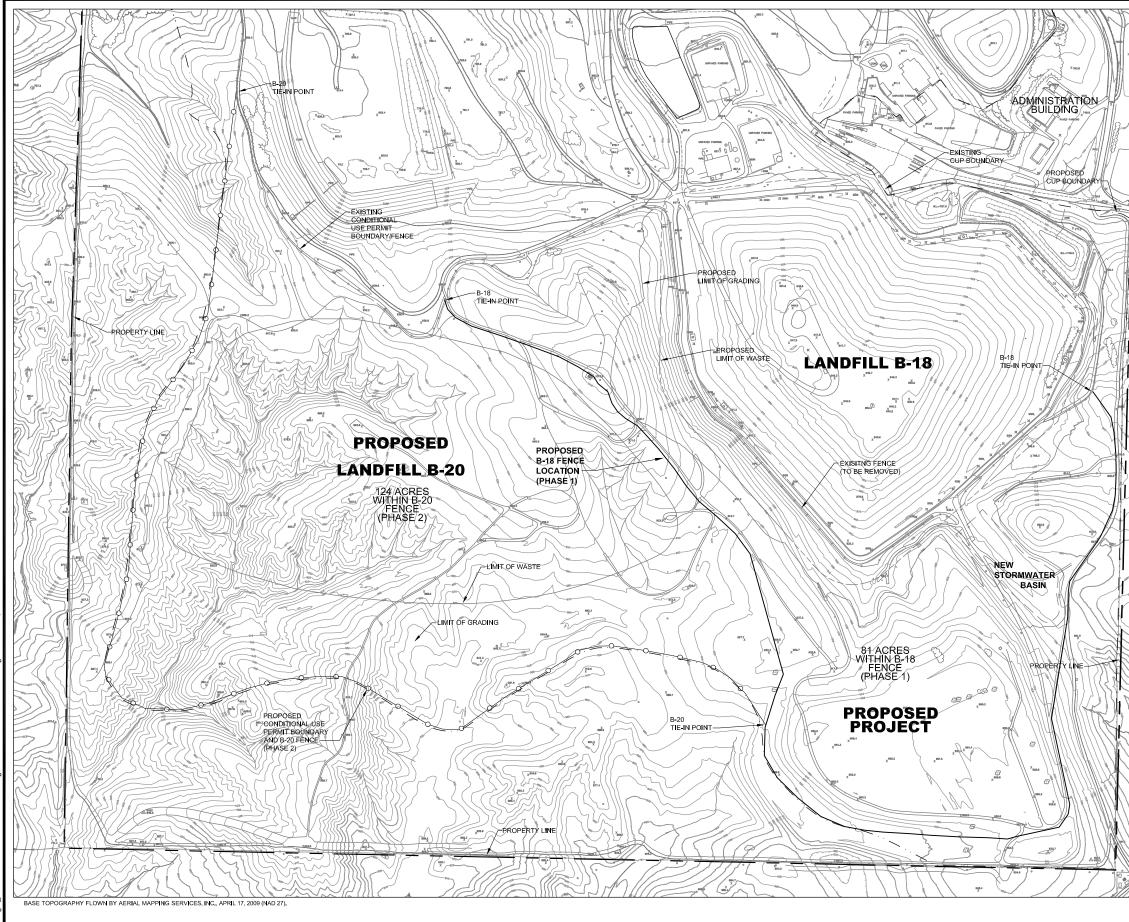
Figure ES-1 Project Location Map B-18/B-20 Hazardous Waste Disposal Project Kettleman Hills Facility






N



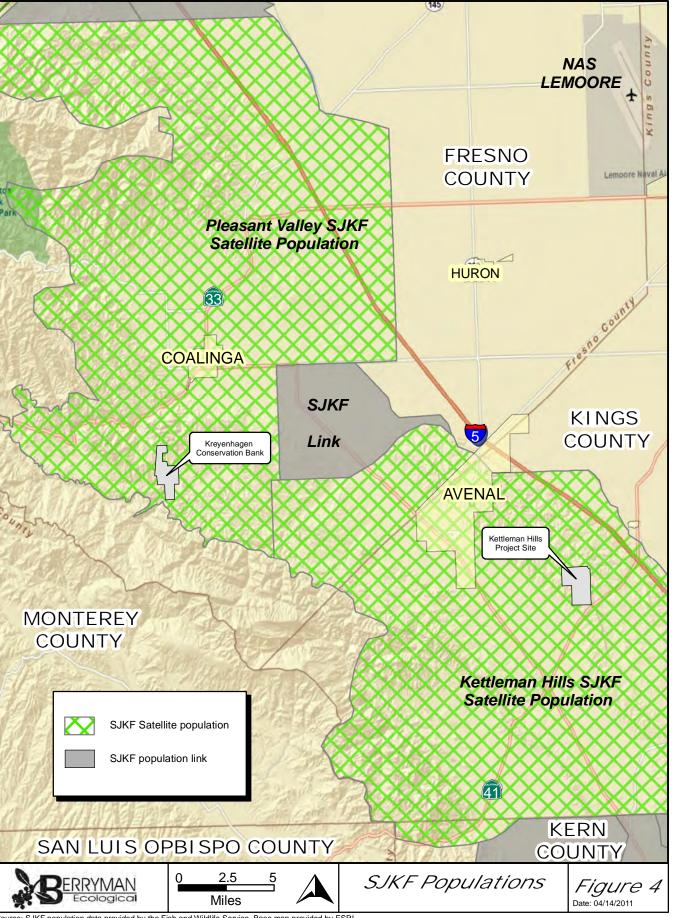


ad\Drawings\ Kettleman LF\083-91887 B-18 Design\083-91887limit of fence-01.dwg 11/02/2009, 09

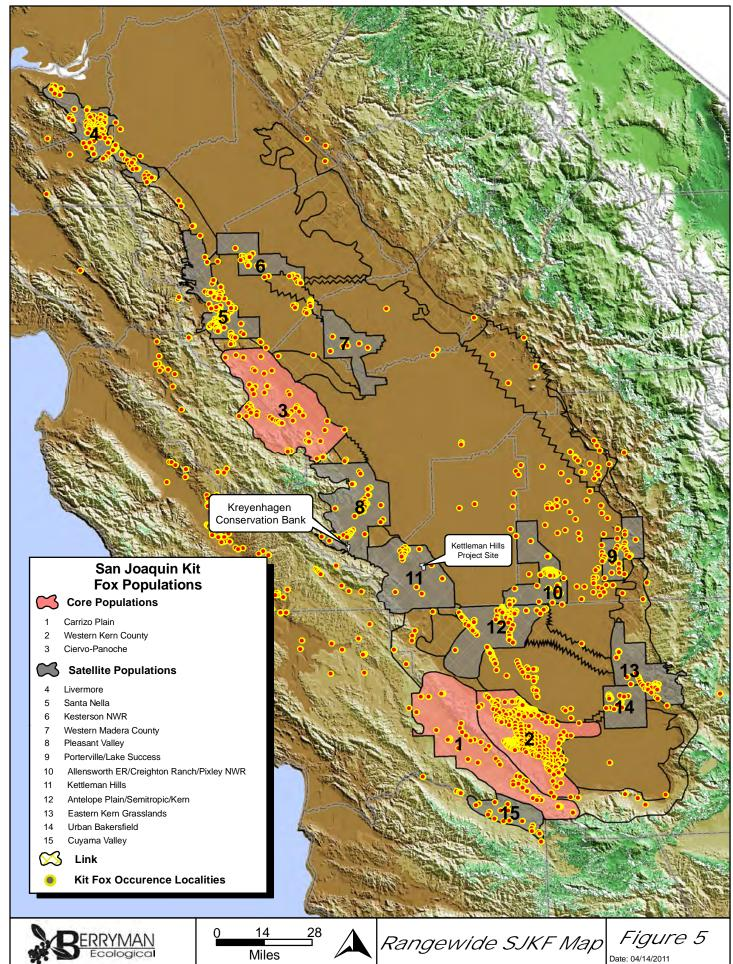


mş.

FIGURE 3 PERIMETER FENCE RELOCATION KETLLEMAN HILLS, CALIFORNIA



Source: SJKF population data provided by the Fish and Wildlife Service. Base map provided by ESRI.



Source: Project data provided by Waste Management. Base map provided by USGS.