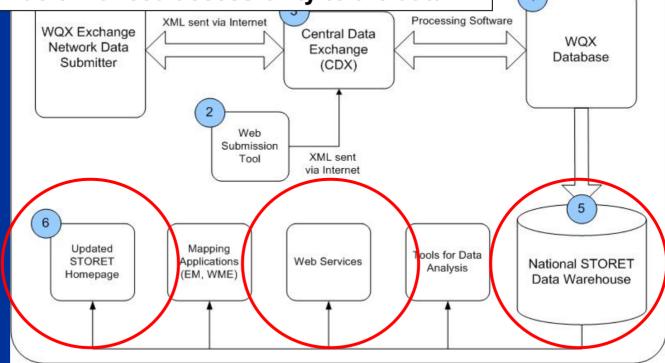
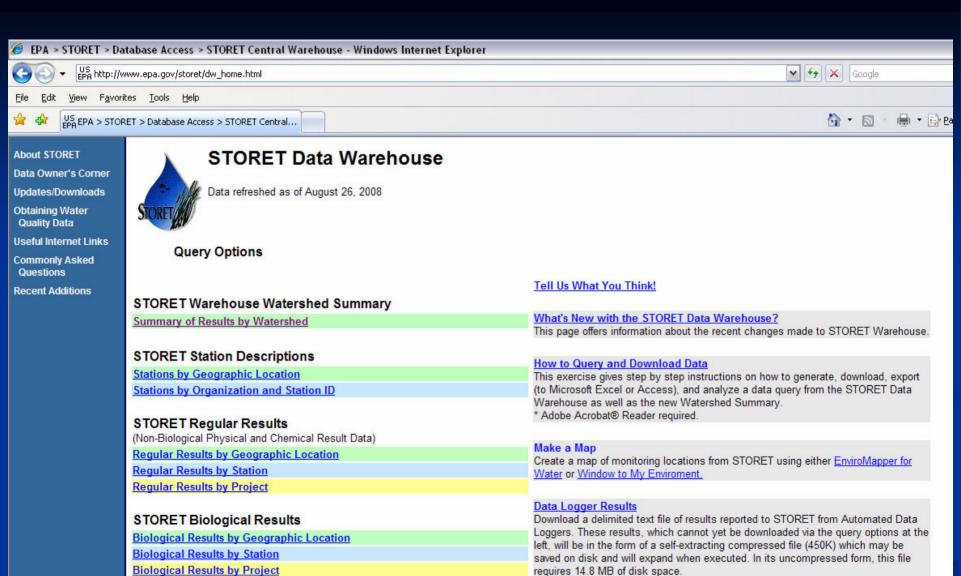
Retrieving Data from the STORET Warehouse

R9 STORET/WQX Workshop for Tribes November 18, 2008

Accessing Data

The National STORET Data Warehouse serves as the national repository for Modern STORET data as well as WQX data. Users may obtain data from the warehouse through the STORET home page: www.epa.gov/storet Web services providing direct access to warehouse data will also provide enhanced accessibility to the data.





STORET Habitat Results

Habitat Results by Station

Habitat Results by Geographic Location

Data Quality Documentation

Select from among available reports which document the standards, methods, practices, and other metadata supplied by data owners to document the quality of the manitoring results found in the National STORET Data Warehouse.

Internet

STORET Warehouse Updates

- The National STORET Data Warehouse enhancements for improved data accessibility
 - New Watershed Summary Available Now
 - New Web Services Available Now
- Please visit the STORET website for more information: www.epa.gov/storet

Watershed Summary Examples



About STORET

Data Owner's Corner

Updates/Downloads

Obtaining Water Quality Data

Useful Internet Links

Commonly Asked Questions

Recent Additions

U.S. ENVIRONMENTAL PROTECTION

STORET

Recent Additions | Contact Us Search: O All EPA This Area

You are here: EPA Home » Water » Wetland, Oceans, and Watersheds » Monitoring and Assessing Water Quality » STORET » STORET Watershed Station Summary

STORET Watershed Station Summary: 18010209

This page provides summary information for water quality data that are available within this watershed. You can access the water quality monitoring data on any of the 'Get Details' links. These data are generated from EPA's STORET database.

Go

The data provided on this page were generated using STORET Web Services. For more information on how to incorporate these data into your application click here.

For this watershed, the following organizations have reported monitoring data:

CADWR - California Department of Water Resources

CALSWAMP - CA Surface Water Monitoring Program (California)

EMAP-CS - Environmental Monitoring and Assessment Program

NARS - EPA National Aquatic Resource Survey Data

Organization ID: CADWR - California Department of Water Resources

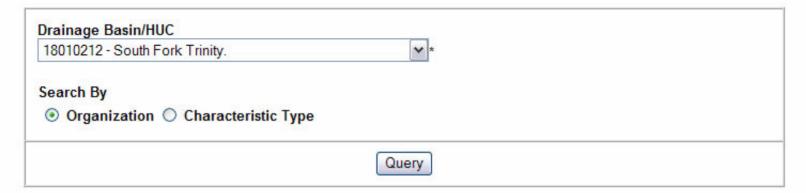
Station ID	Station Name/Summary Information	Period of Record
1595.00	F3100200 (Get Details) 55-Physical	06/09/1993-06/16/1994
1596.00	F3100300 (Get Details) 43-Physical,	06/09/1993-06/16/1994
1597.00	F3100500 (Get Details) 48-Physical	06/09/1993-06/16/1994

STORET

Decent Additions I	Contact Us I Print Ver	sion Search:	GO
Recent Additions I	Contact us i Print ver	sion Search:	00

EPA Home > Water > Wetlands, Oceans, & Watersheds > Monitoring and Assessing Water Quality > STORET > Data Warehouse

Results by Watershed



Organizations, 10 Stations, 323 Characteristics, 23,222 Results

Organization

All Organizations of the Watershed

CADWR - California Department of Water Resources 01/14/1992 - 03/04/2002 (60) Records

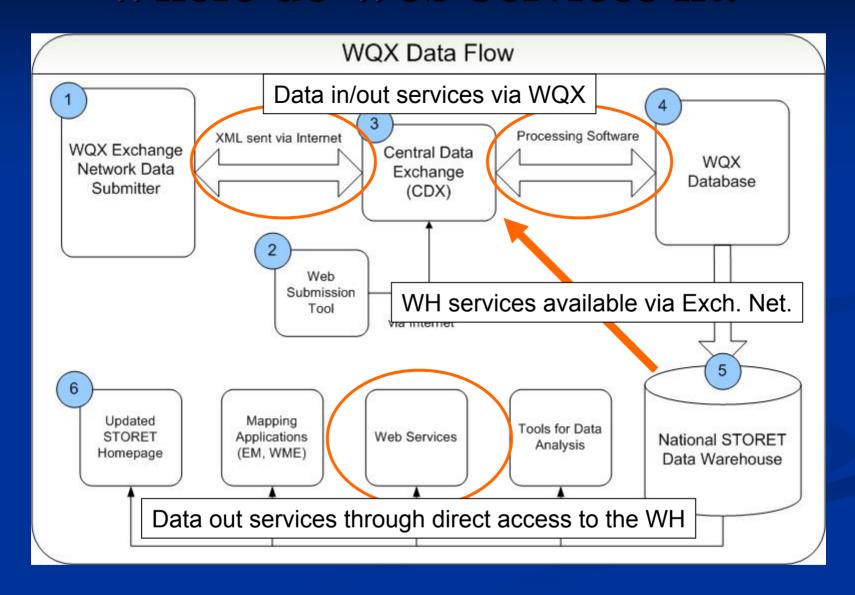
1 Stations

60 Physical,

CALSWAMP - CA Surface Water Monitoring Program (California) 02/26/2002 - 06/18/2002 (349) Records

2 Stations

Where do Web Services fit?

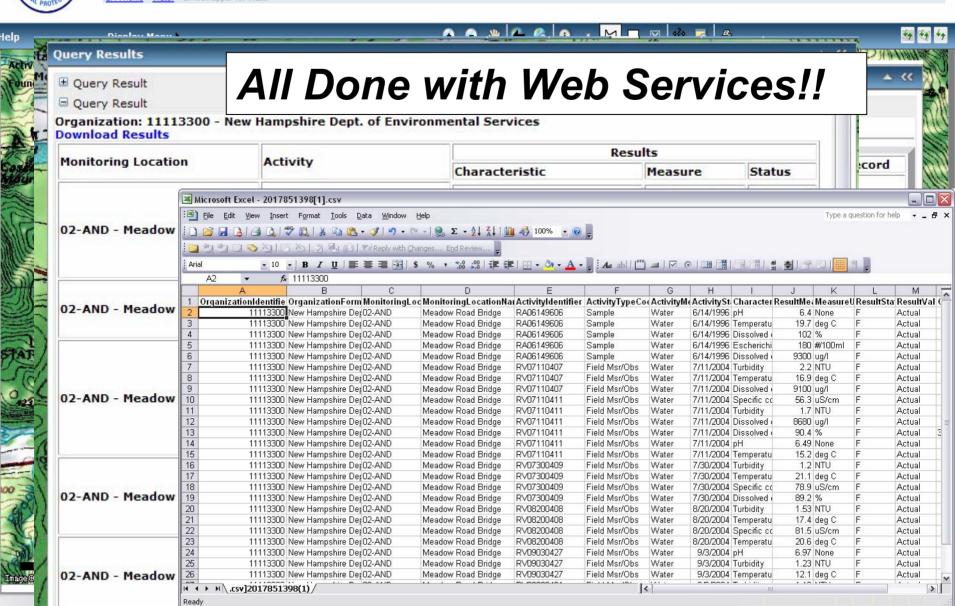




EnviroMapper for Water

Recent Additions | Contact Us

EPA Home > Water > EnviroMapper for Water



An example using Monitoring Data

