## Lake Superior Environmental Monitoring Collaborative







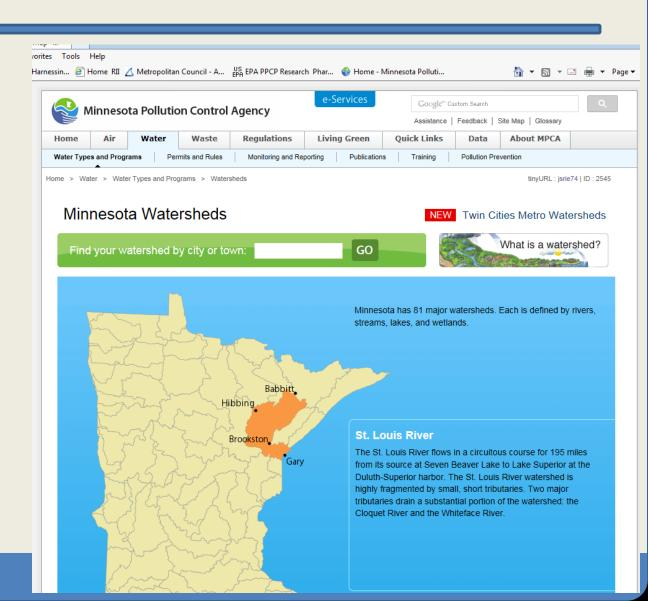
November 19-20, 2014

US EPA Office of Research & Development MED Conference Center, Duluth

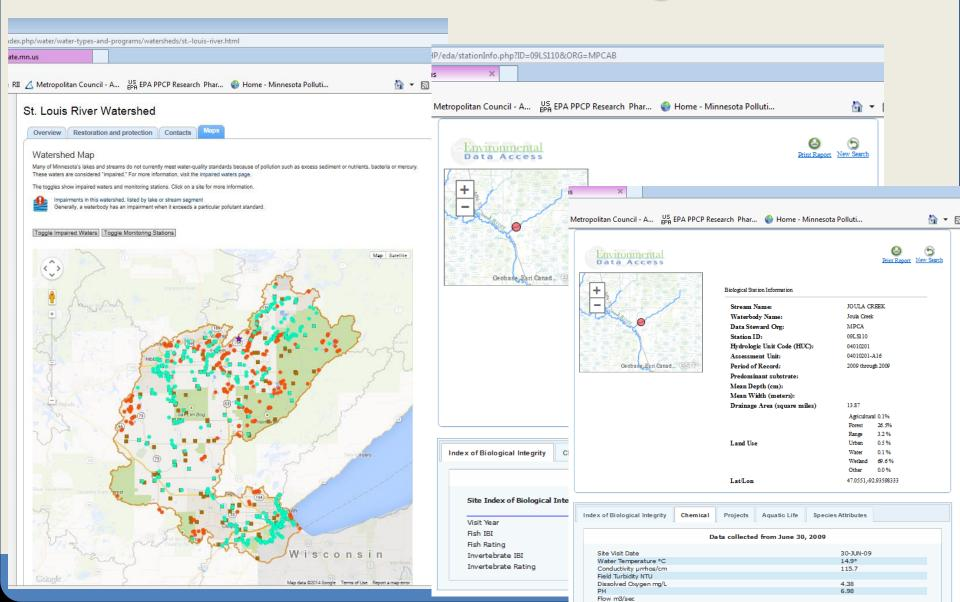
State of Minnesota Monitoring Data

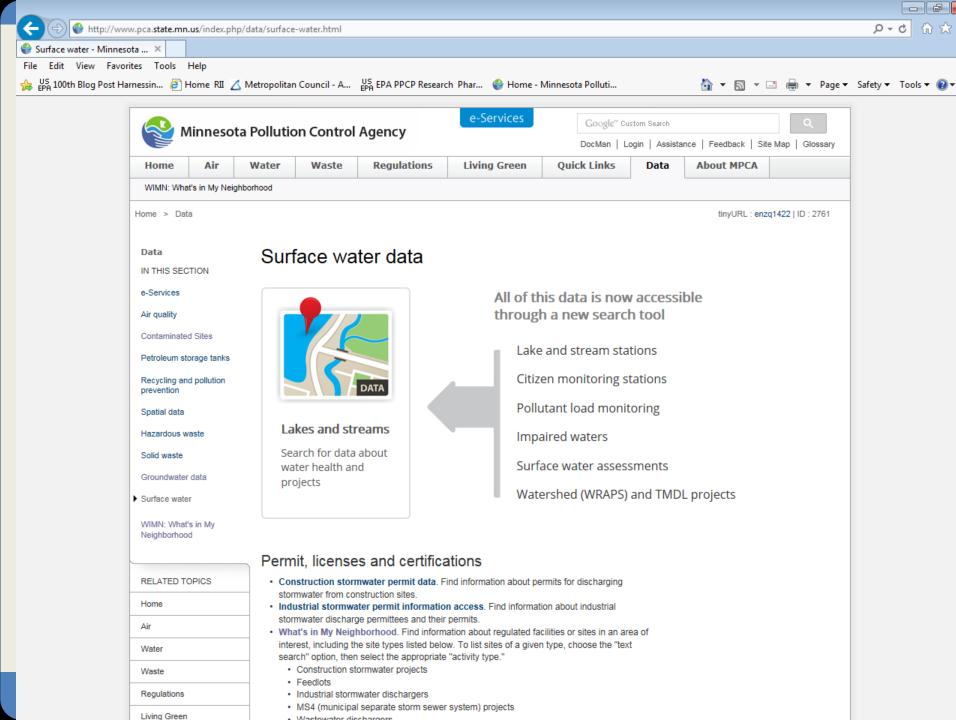
## Data Sharing: MN Examples

- Web access to data
- State agency partnership

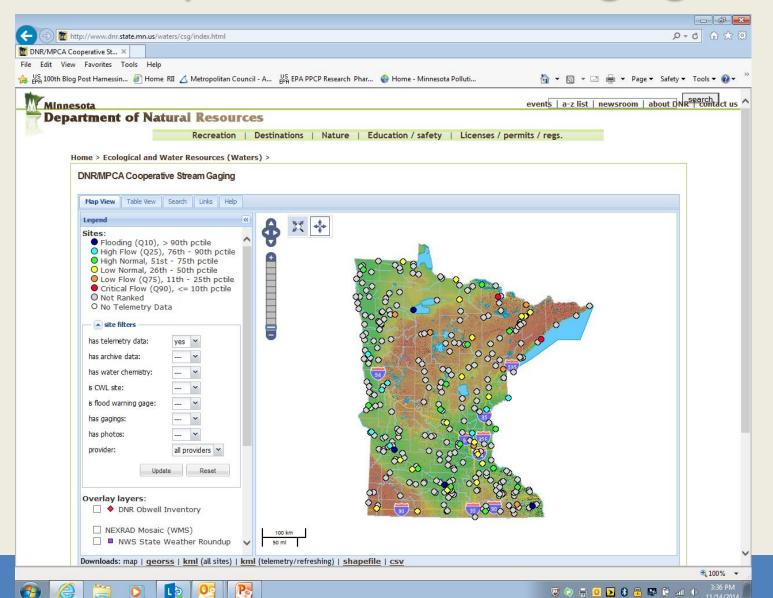


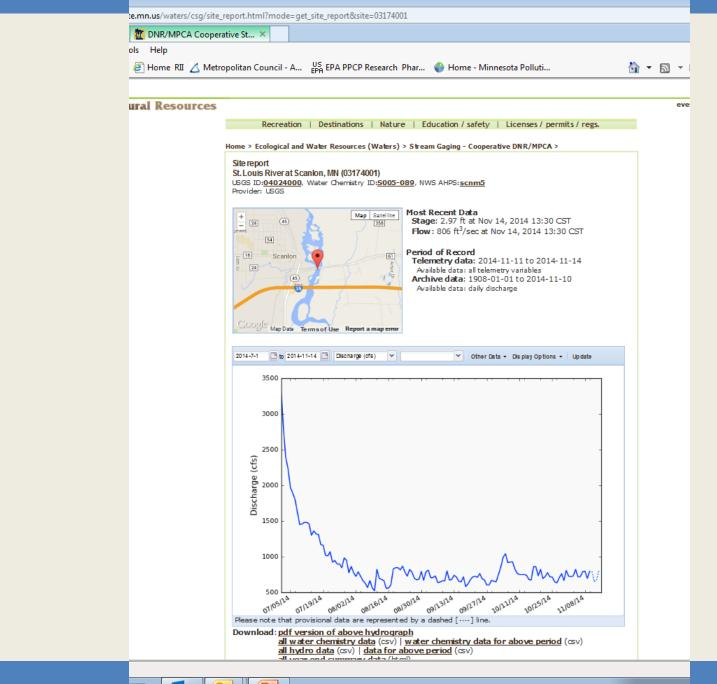
## MPCA Watershed Web Pages & EDA





### **DNR Cooperative Stream Gaging Site**







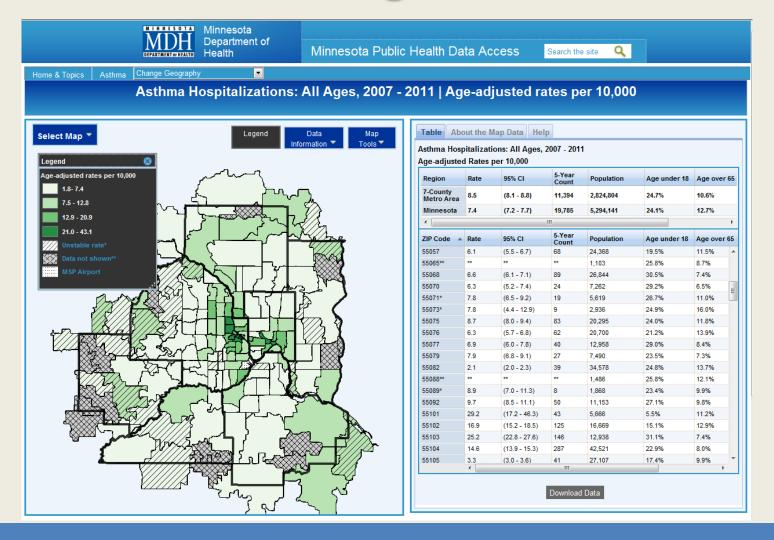








# MDH Environmental Public Health Tracking Portal



A http://esimetcistate.inin.us/keywatercist/#3unacewater		
nental Data Access 🔼 MN Key Water Info List 💢		
View Favorites Tools Help		
h Blog Post Harnessin <equation-block> Home RII 🔬 Metropolitan Council - A US EPA PPCP Research Phar 😵 Home - Minnesota Polluti</equation-block>	å • ⋒ • ⊡ 🖶 •	

### Surface water

### Metropolitan Council Environmental Information Management System

Expand for more information... Provider: Metropolitan Council Environmental Services (MCES)

Interactive webpages that allow professionals, students, researchers, and citizens access to water quality-related data and information from the Minneapolis-St. Paul area rivers, streams, lakes, and wastewater treatment plants, as well as precipitation data from various locations.

### Lake Finder

Hide extra information... Provider: Minnesota Department of Natural Resources

Type of information provided	Summarized Information/ Reports/ Maps
Format of the information	Web page with maps and graphs
Type of user the site is designed for	General public looking for information related to recreation, fishing, water quality and fish consumption advisory
Typical uses for the site's information	Fish consumption advisories, Lake Maps, Water Quality, water clarity, lake surveys (fisheries)
Category of water	Lakes and some parts of large river system
How often is the information updated	Variable based on the harvested data maintenance schedule

Hide extra information...

Lakefinder is a web application targeted to the general public interested in information about a specific lake. Not all lakes have been surveyed.

### Streamflow Gaging

Expand for more information... Provider: Minnesota Department of Natural Resources

A joint effort between the USGS, National Weather Service, MPCA, and the Minnesota Department of Natural Resources, this site provides access to river and stream gauge information across the state.

### Watershed webpages – a variety of data and information on Minnesota's watersheds

Expand for more information... Provider: Minnesota Pollution Control Agency (MPCA)

An interactive map interface allowing citizen and professional users to access data and information on Minnesota's watersheds, water monitoring, and management activities going on in them.

### Impaired Waters List