Investigating Indoor Air Exposures from Seasonal Hunting Activities

Rick Peltier

University of Massachusetts, Amherst

Eric Liberda, Ryerson University & Len Tsuji, University of Toronto-Scarborough

September 20th, 2016

First Nations

Major Canadian groups: First Nations, Inuit, and Metis

First Nations



(Nations Encyclopedia, 2004

Inuit



Metis



(First Peoples of Canada, 2014)



Ontario

Moose Factory

Quebec



UMassAmhers

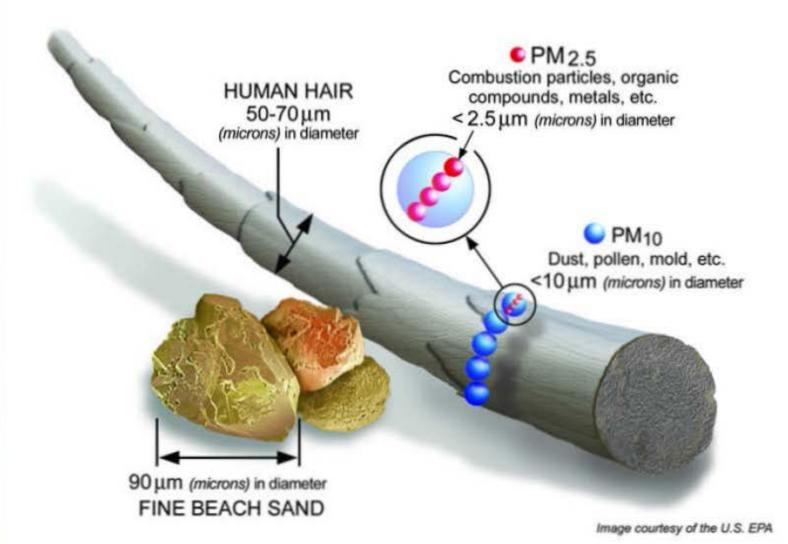


Sociocultural Importance

- Social family members return for the hunt
- Socio-cultural intergenerational transmission of knowledge







Challenges

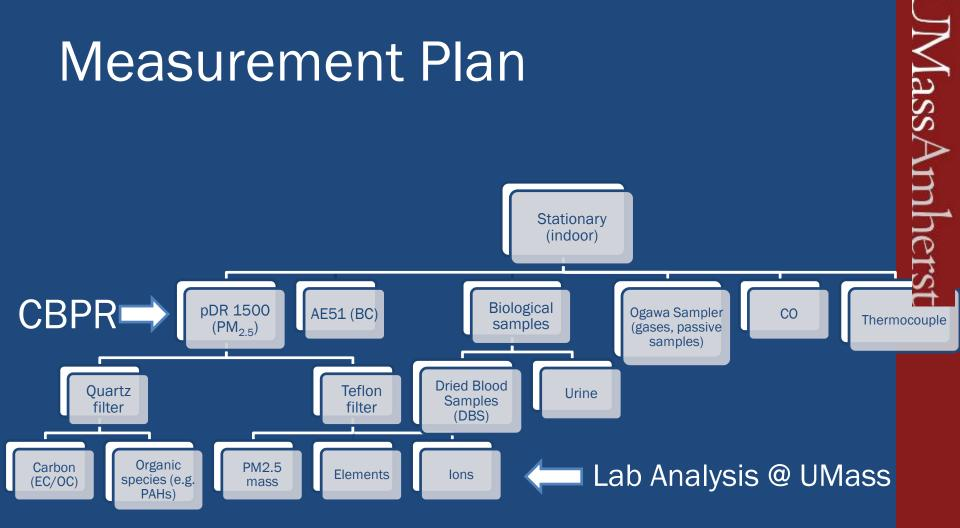
- Logistics
- Multinational IRB/Ethics
- Manual logging of data
- Willingness of participants for certain sampling approaches








Measurement Plan







JMassAmhers:

Summary Statistics, real time data

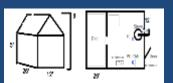
BC						PM 👼		
Site	Ν	$AM \pm SD$	Median	Min-Max	N	$AM \pm SD$	Median	Min-Max
3a	2373	5.54 ± 19.6	0.4	0.05-332	1329	156.9 ± 801.4	12	0.5-14870
3b	1370	8.94 ± 31.2	0.99	0.05-637.6	1230	64.9 ± 185	12.9	2.17-3105
3c	429	5.51 ± 15.2	2.59	0.05-129.7	1337	44.2 ± 150.9	10.6	0.5-1916
4					2240	43.7 ± 89.3	13.5	0.5-903.4
5					1916	125.6 ± 302.3	32.3	1.24-4620

- Data for Sites 1 and 2 not available
- For Sites 4 and 5, BC data was not available/valid

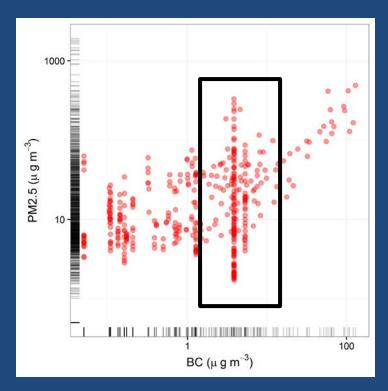
Site 3c

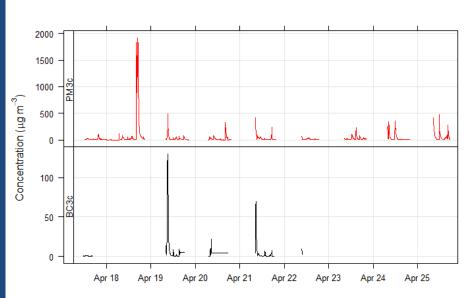


Site 3c

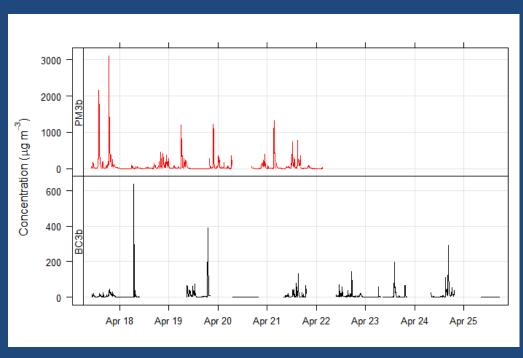


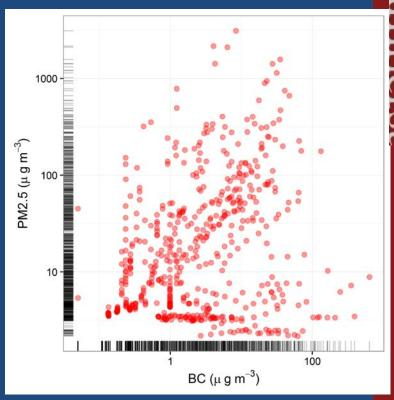
- Samples collected between April 1725, 2016
- Instruments were shut down overnight, so data is available only during the day
- Average temperature and RH were 20.7°C and 40.5% respectively



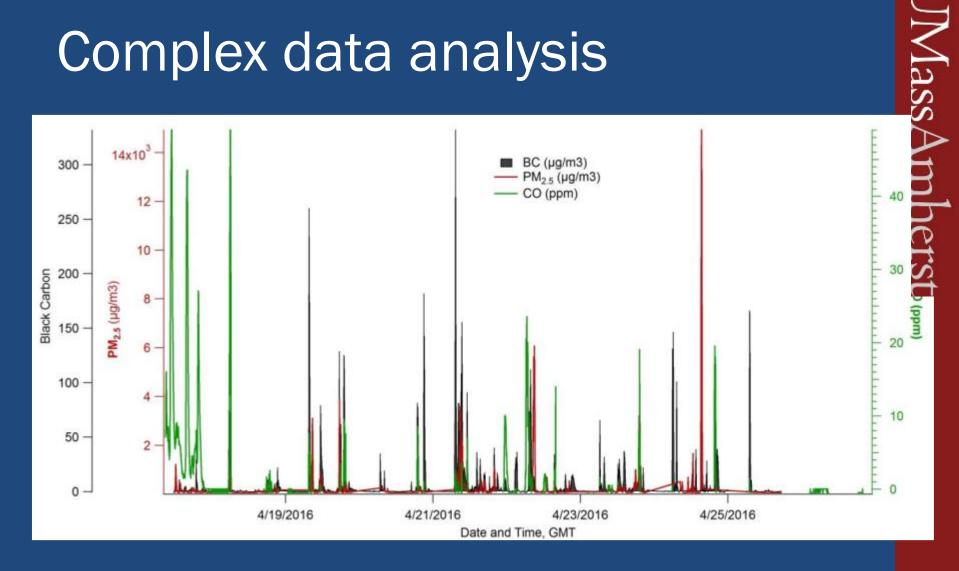


Site 3b

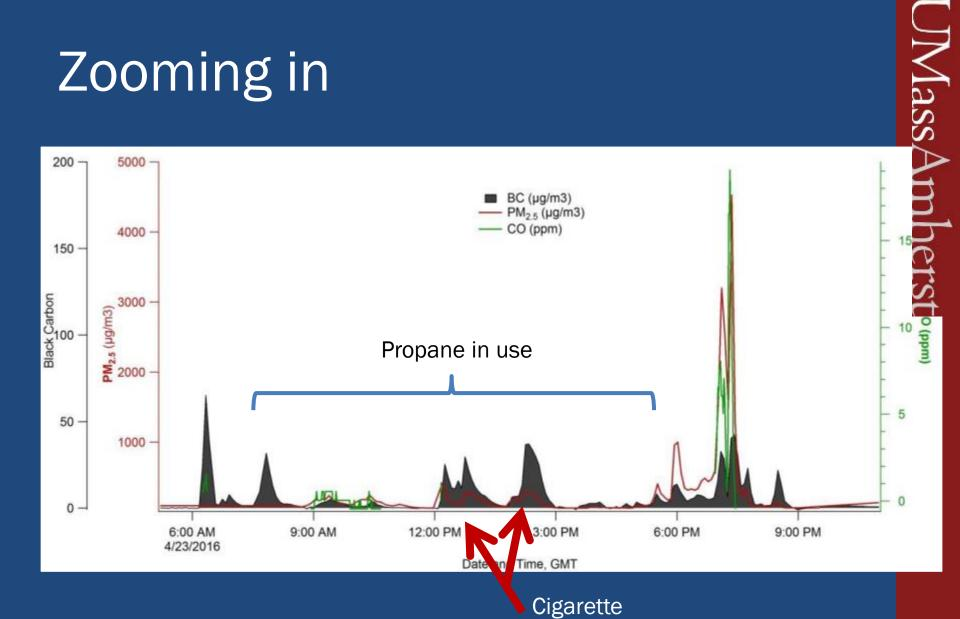




Complex data analysis



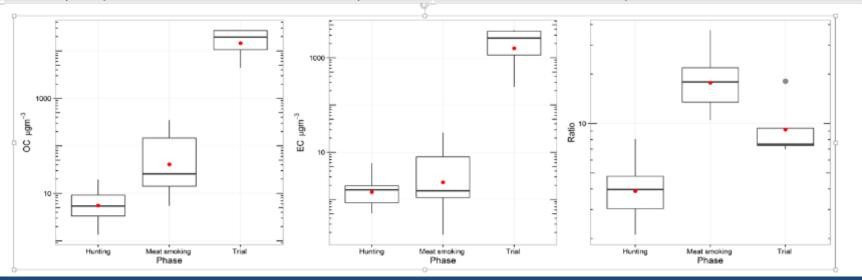
Zooming in



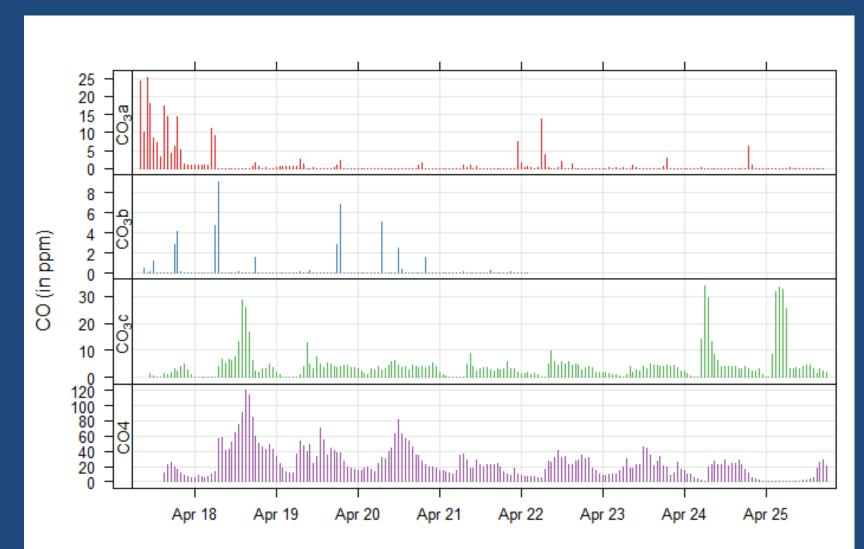
Smoking?

Hunting conditions vs others

Phase		ос			EC			OC/EC Ratio			
	riiase	N	AM ± SD	Median	Min-Max	AM ± SD	Median	Min-Max	AM ± SD	Median	Min-Max
	2a	21	7.16 ± 5.44	5.42	1.35-19.5	1.71 ± 1.18	1.60	0.51-5.87	4.10 ± 1.44	3.97	2.11-8.05
0	1c	19	86.2 ± 97.7	25.7	5.44-347.8	4.85 ± 6.12	1.53	0.18- 25.8	18.7 ± 6.74	17.9	10.5-36.9
	1b										
	1a	4	2389 ±1664	2754	243.8- 3805	18090 ±10900	20440	4402-27080	10.02 ± 5.39	7.50	7-18.1
	2b										



CO variability



Propane Intervention

- Mean CO: 6.4ppm (propane), 9.5ppm (wood)
- Peak CO: 24ppm versus 50ppm
- Mean PM_{2.5}: 34μ g/m3 versus 176 μ g/m3
- Peak PM_{2.5}: 653 μ g/m3 versus 14,868 μ g/m3






Successes (so far)



- Tribal enthusiasm
- Community engagement
 - Embracing youth in a culturally-relevant context
- Identification of some clear hazards.
- Recommendations of some (somewhat straightforward) solutions.
- But, still more to do...

Early Conclusions

- Hunting activity exposes families to known hazards.
- Active aversion and intervention can reduce exposures.
- Tribal partners are willing stakeholders, and value research that considers culture.



Acknowledgements

<u>UMass</u>

F Kiros, R Kallin, P Pant

U of T

R Moriarty, M. Wilton


Fort Albany First Nation

R. Davey, Tribal elders, and the 20+ participants in this project.

Project Funding

US EPA as R835605 to Peltier, and to CIHR (MOP-133395) awards to Liberda and Tsuji

This work was developed under Assistance Agreement No R835605 awarded by the U.S. Environmental Protection Agency to the University of Massachusetts. It has not been formally reviewed by EPA. The views expressed in this document are solely those of Peltier, Liberda, and Tsuji, and do not necessarily reflect those of the Agency. EPA does not endorse any products or commercial services mentioned in this publication.



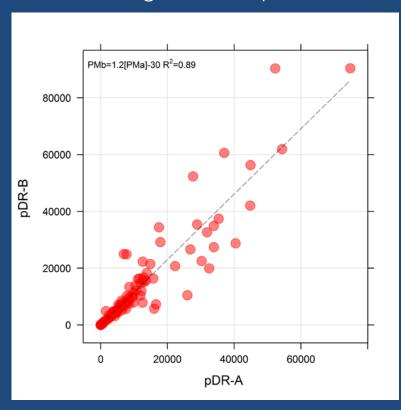
	3a	3b	3c	4	5		
Coordinates	Coordinates 52.13482 N, 81.12984 W.		52.13482 N, 81.12984 W.	52°10'32.9"N 81°51'27.4"W			
Relative location		o East - James Bay I, North, West- Muskeg	<u> </u>	Surrounded by tr	Surrounded by trees and muskeg.		
Number of people in cabin	3	2	3	1	5 (3 adults, 2 teenagers)		
Cabin door		South side of cabin	South side of cabin cabin door open to open space unlike the other 2 that opened towards a tree line	South	East		
Stove type	Gas Barrel stove for wood burning. but top hole for wood did not have a sturdy cover like the other cabins, just used an old frying pan Gas Barrel Stove for wood burning Gas Barrel Stove for wood burning						
Cooking	Propage on Coleman	Napatha on Coleman stove	Propane on Coleman stove	Naphtha/ Propane on Coleman stove/ wood stove	Propane on Coleman stove/ wood stove		
Structure	Plywood, fully insulated, fully sealed Plywood, platform floor with plywood, canvas and tarp roof. weather windows with wood floor (note in the blook of the bloo						
Wood type	_	ift, and cedar half way r is known to be smok	Cedar/ Spruce				
Smoke stack	Short chimney outside of cabin (< 1 m) Used elbow to divert smoke away from cabin in south winds	Relative medium length chimney(> 1 m outside cabin) Utilized elbow to divert smoke away from cabin during south winds	Relative long length chimney length (>2 m outside cabin) Utilized elbow to divert smoke away from cabin during south winds	Vertical pipe straight out of roof	Two 90 degree elbows (through wall) with roof clearance vertical pipe; well sealed with minor gap in wall to exterior.		

Data Treatment

- For PM_{2.5} data, any data points less than 1 μ g/m³ were replaced with ½ DL, i.e. 0.5 μ g/m³
- For BC data, any data points less than 100 ng/m³ were replaced with ½ DL, i.e. 50 ng/m³ and the data was converted to µg/m³
- For metal and ion data, all points <DL were replaced by 0.5 DL for that element

Instrument intercomparison

Comparison of $PM_{2.5}$ concentrations ($\mu g/m^3$) measured using two different pDR units



Comparison of BC concentrations (µg/m³) measured using two different microAethalometer units

