gm × 8-P OPRA-AR Info-

STATE OF COLORADO

John W. Hickenlooper, Governor Christopher E. Urbina, MD, MPH Executive Director and Chief Medical Officer

Dedicated to protecting and improving the health and environment of the people of Colorado

4300 Cherry Creek Dr. S. Denver, Colorado 80246-1530 Phone (303) 692-2000 Located in Glendale, Colorado Laboratory Services Division 8100 Lowry Blvd. Denver, Colorado 80230-6928 (303) 692-3090

http://www.cdphe.state.co.us



March 18, 2011

James Martin Regional Administrator USEPA Region VIII 1595 Wynkoop Street Denver, CO 80202-1129

RE: 2010 Colorado Designations for 1-hour Sulfur Dioxide NAAQS

Dear Mr. Martin:

Pursuant to the provisions of section 107(d)(1) of the Clean Air Act, the state of Colorado submits to the Environmental Protection Agency the attached area designations for the 1-Hour Sulfur Dioxide National Ambient Air Quality Standard (NAAQS), as revised on June 2, 2010. Federal law requires that the state of Colorado submit the recommended designations for the 1-Hour Sulfur Dioxide NAAQS to the EPA by June 2, 2011, and this letter provides the designations of "attainment" and "attainment/unclassifiable" as applicable for all air quality control regions (AQCRs) in Colorado.

The enclosed technical support document provides a table and map which describes each AQCR and its designation and provides supporting analysis. The technical support document makes a strong case that these designation recommendations are accurate and supportable for EPA approval. The attainment designations for the Denver Metropolitan Area (AQCR 3) are based on actual air quality monitoring data for the 2008-2010 time periods. The attainment/unclassifiable designations for areas lacking representative monitoring are based on the State's estimation that 1-Hour Sulfur Dioxide levels in these AQCRs are not out of compliance with the 1-Hour Sulfur Dioxide NAAQS.

RECEIVED U.S. EPA Region 8 RA's Office

MAR 3 0 2011

The enclosed area classifications for the 2010 1-Hour Sulfur Dioxide NAAQS were adopted by the Colorado Air Quality Control Commission following a public hearing held on March 17, 2011. If you have any questions regarding this submittal, please contact Garry Kaufman, Interim Administrator for the Air Quality Control Commission, at (303) 692-3478 or Paul Tourangeau, Director of the Air Pollution Control Division, at (303) 692-3114.

Sincerely,

Christopher E. Urbina, MD, MPH

Executive Director and Chief Medical Officer

Colorado Department of Public Health and Environment

Enclosure

- State of Colorado, Technical Support Document for 1-Hour Sulfur Dioxide Standard Attainment in Colorado

State of Colorado

Technical Support Document for 1-Hour Sulfur Dioxide Standard Attainment in Colorado



March 17, 2011

Colorado Department of Public Health and Environment

Air Pollution Control Division 4300 Cherry Creek Drive South Denver, Colorado 80246

Contents

Designation Recommendation	3
Overview	
Air Quality Data	
Figure 1. Map of 1-Hour Sulfur Dioxide Ambient Air Monitoring Sites 2008-2010	
Figure 2. Colorado 1-Hour Sulfur Dioxide Ambient Air Concentration Trends (CDPHE)	
Figure 3. Colorado 1-Hour Sulfur Dioxide Ambient Air Concentration Trends (Other)	
Table 1. Colorado 1-Hour Sulfur Dioxide Monitoring Data Summary (CDPHE)	6
Table 2. Colorado 1-Hour Sulfur Dioxide Monitoring Data Summary (Other)(Other)	
Summary Conclusions	
Table 3. Recommended 1-Hour Sulfur Dioxide Designations by Area for Colorado	
Figure 4 Man of Air Quality Control Regions for 1-Hour Sulfur Dioxide Designations in Colorado	11

Colorado Analysis for 1-Hour Sulfur Dioxide Attainment

Designation Recommendation

The State recommends that the entire state of Colorado be designated as <u>attainment</u> or <u>attainment/unclassifiable</u> for the 2010 revised 1-hour sulfur dioxide standard. This recommendation is based on monitoring information that indicates the region is in compliance with the revised 1-hour sulfur dioxide standard.

Overview

On June 2, 2010, the U.S. Environmental Protection Agency (EPA) promulgated a new National Ambient Air Quality Standard (NAAQS) for sulfur dioxide as a 1-hour average. The level was set at 75 ppb as the 3-year average of the 99th percentile 1-hour daily maximum values. States are required to submit area designation recommendations to EPA by June 2, 2011.

The Air Pollution Control Division (APCD) of the Colorado Department of Public Health and Environment (CDPHE) currently operates two sulfur dioxide analyzers in Colorado, both in the Denver metropolitan area. All sulfur dioxide monitoring for the 2008-2010 period shows the 3-year averages of the 99th percentile 1-hour daily maximum values to be below the level of the NAAQS. There are no other known monitoring sites for sulfur dioxide in Colorado that are currently in operation and meet EPA quality assurance criteria. Thus, the APCD is proposing that Colorado be designated as attainment or attainment/unclassifiable for the entire state (excluding tribal lands over which the APCD has no jurisdiction).

The EPA requires states base their designation recommendations on monitoring data results from the most current complete three year period. The following analysis discusses air quality data as necessary to demonstrate that Colorado should be designated as attainment or attainment/unclassifiable for the new 1-hour sulfur dioxide NAAQS. It must also be noted that this attainment demonstration applies only to non-tribal lands over which the State of Colorado has direct air quality jurisdiction.

Air Quality Data

The air quality analysis looked at all known monitoring sites for the 1-hour sulfur dioxide standard in Colorado for 2008 through 2010. A map of the two APCD site locations currently in operation in Colorado (CAMP and Welby) is presented in Figure 1. Other historic sites were also examined.

Figure 2 presents long term trends for the APCD's CAMP and Welby sites as the 3-year average of the 99th percentile daily maximum values, as well as data for a historic APCD site (South Adams). It is evident that ambient 1-hour sulfur dioxide levels have decreased dramatically over time and are now well below the level of the new 1-hour NAAQS. Much of this decrease is likely due to emissions reductions in major stationary sources and reduced sulfur levels in diesel fuels.

Figure 3 presents trends from some historic sites that were operated by Colorado Springs Utilities. While these sites ended operation in 2001, they do provide information that attainment of the new 1-hour NAAQS is likely in other areas of Colorado.

Tables 1 & 2 present a summary of the 99th percentile data for all these sites, as well as the 3-year average calculations. These tables also indicate years that are not complete for true data assessments, but have been used in this analysis.

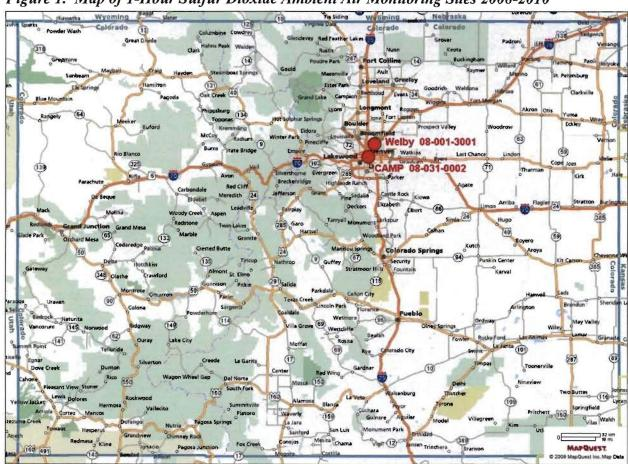


Figure 1. Map of 1-Hour Sulfur Dioxide Ambient Air Monitoring Sites 2008-2010

Figure 2. Colorado 1-Hour Sulfur Dioxide Ambient Air Concentration Trends (CDPHE)

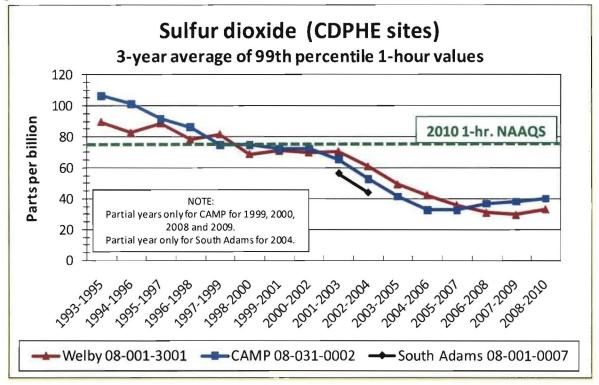


Figure 3. Colorado 1-Hour Sulfur Dioxide Ambient Air Concentration Trends (Other)

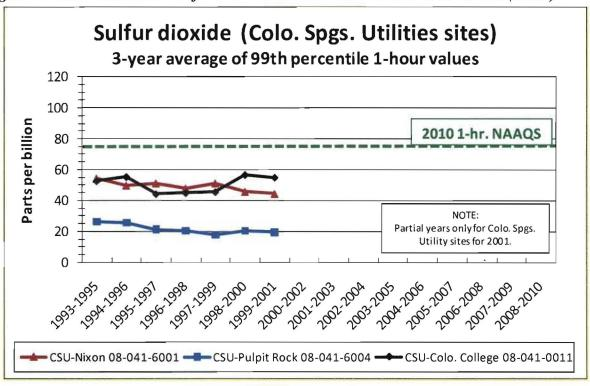


Table 1. Colorado 1-Hour Sulfur Dioxide Monitoring Data Summary (CDPHE)

	CDPHE-APCD sites					
	Well	<u>by</u>	CAMP		South Adams	
	AQS# 08-001-3001		AQS# 08-031-0002		AQS# 08-001-0007	
	99%ile 1-hr.	3-yr. Avg.	99%ile 1-hr.	3-yr. Avg.	99%ile 1-hr.	3-yr. Avg.
Year	(ppb)	(ppb)	(ppb)	(ppb)	(ppb)	(ppb)
1993	92		117			
1994	76		107			
1995	100	89	95	106		
1996	71	82	101	101		
1997	94	88	78	91		
1998	69	78	79	86		
1999	81	81	67 *	75		
2000	56	69	78 *	75		
2001	75	71	71	72	69	
2002	78	70	68	72	64	
2003	58	70	57	65	36	56
2004	46	61	33	53	32 *	44
2005	43	49	34	41		
2006	37	42	31	33		
2007	27	36	33	33		
2008	28	31	46 *	37		
2009	33	29	35 *	38		
2010	38	33	39	40		

New Standard:

3-yr. Avg. of 1-hr. 99th percentile = 75 ppb

NOTE: * 1999, 2000, 2008, 2009 are incomplete years for CAMP

^{* 2004} is an incomplete year for South Adams

Table 2. Colorado 1-Hour Sulfur Dioxide Monitoring Data Summary (Other)

	Colorado Springs Utilities sites					
	CSU-Nixon		CSU-Pulpit Rock		CSU-Colo. College	
	AQS# 08-041-6001		AQS# 08-041-6004		AQS# 08-041-6011	
	99%ile 1-hr.	3-yr. Avg.	99%ile 1-hr.	3-yr. Avg.	99%ile 1-hr.	3-yr. Avg.
Year	(ppb)	(ppb)	(ppb)	(ppb)	(ppb)	(ppb)
1993	58		27		46	
1994	51		28		60	
1995	53	54	24	26	52	53
1996	45	50	25	26	54	55
1997	55	51	15	21	27	44
1998	43	48	22	21	54	45
1999	55	51	17	18	56	46
2000	39	46	23	21	60	57
2001	39 *	44	19 *	20	49 *	55
	(shut down)		(shut down)		(shut down)	

New Standard:

3-yr. Avg. of 1-hr. 99th percentile = 75 ppb

NOTE: * 2001 is an incomplete year for CSU-Nixon, CSU-Pulpit Rock, CSU-Colo. College

Summary Conclusions

The data and analysis presented provide documentation and compelling evidence supporting a finding that Colorado should be designated as attainment or attainment/unclassifiable for the 2010 1-hour sulfur dioxide NAAQS. It is important to note that only areas over which Colorado has direct air quality jurisdiction are included in this attainment attainment/unclassifiable finding and recommendation. The Southern Ute Indian Tribe, and the Southern Ute Indian Tribe/State of Colorado Environmental Commission, as well as the Ute Mountain Ute Indian Tribe, are distinct nations or entities and consequently such Tribal lands are specifically excluded from this designation recommendation.

Table 3 provides a complete listing of the recommended designations, by area. Figure 4 provides a map of the Air Quality Control Regions for the 1-hour sulfur dioxide designations in Colorado. These recommendations are based on current monitoring information that indicates compliance with the revised standard.

Table 3. Recommended 1-Hour Sulfur Dioxide Designations by Area for Colorado

2010 Colorado Designations for the 1-Hour Sulfur Dioxide NAAQS (based on 2007–2009 monitoring data)		
Air Quality Control Regions (AQCR)	Sulfur Dioxide NAAQS Designation	
State AQCR 01 Logan County Morgan County Phillips County Sedgwick County Washington County Yuma County	Attainment/Unclassifiable	
State AQCR 02 Larimer County Weld County	Attainment/Unclassifiable	
State AQCR 03 Adams County Arapahoe County Boulder County (including the portion of Rocky Mountain National Park therein) Broomfield County Clear Creek County Denver County Douglas County Jefferson County Gilpin County	Attainment	
State AQCR 04 El Paso County Park County Teller County	Attainment/Unclassifiable	
State AQCR 05 Cheyenne County Elbert County Kit Carson County Lincoln County	Attainment/Unclassifiable	
State AQCR 06 Baca County Bent County Crowley County Kiowa County Otero County Prowers County	Attainment/Unclassifiable	
State AQCR 07 Huerfano County Las Animas County Pueblo County	Attainment/Unclassifiable	

Colorado Recommended 1-Hour SO₂ Designations Technical Support Document March 17, 2011 _____

2010 Colorado Designations for the 1-Hour Sulfur Dioxide NAAQS (based on 2007–2009 monitoring data)		
Air Quality Control Regions (AQCR)	Sulfur Dioxide NAAQS Designation	
State AQCR 08 Alamosa County Conejos County Costilla County Mineral County Rio Grande County Saguache County	Attainment/Unclassifiable	
State AQCR 09 Archuleta County (part) excluding Southern Ute Indian Tribe (SUIT) lands Dolores County La Plata County (part) excluding SUIT and Ute Mountain Ute Tribe lands Montezuma County (part) excluding SUIT and Ute Mountain Ute Tribe lands San Juan County	Attainment/Unclassifiable	
State AQCR 10 Delta County Gunnison County Hinsdale County Montrose County Ouray County San Miguel County	Attainment/Unclassifiable	
State AQCR 11 Garfield County Mesa County Moffat County Rio Blanco County	Attainment/Unclassifiable	
State AQCR 12 Eagle County Grand County Jackson County Pitkin County Routt County Summit County	Attainment/Unclassifiable	
State AQCR 13 Chaffee County Custer County Fremont County Lake County	Attainment/Unclassifiable	

Figure 4. Map of Air Quality Control Regions for 1-Hour Sulfur Dioxide Designations in Colorado

