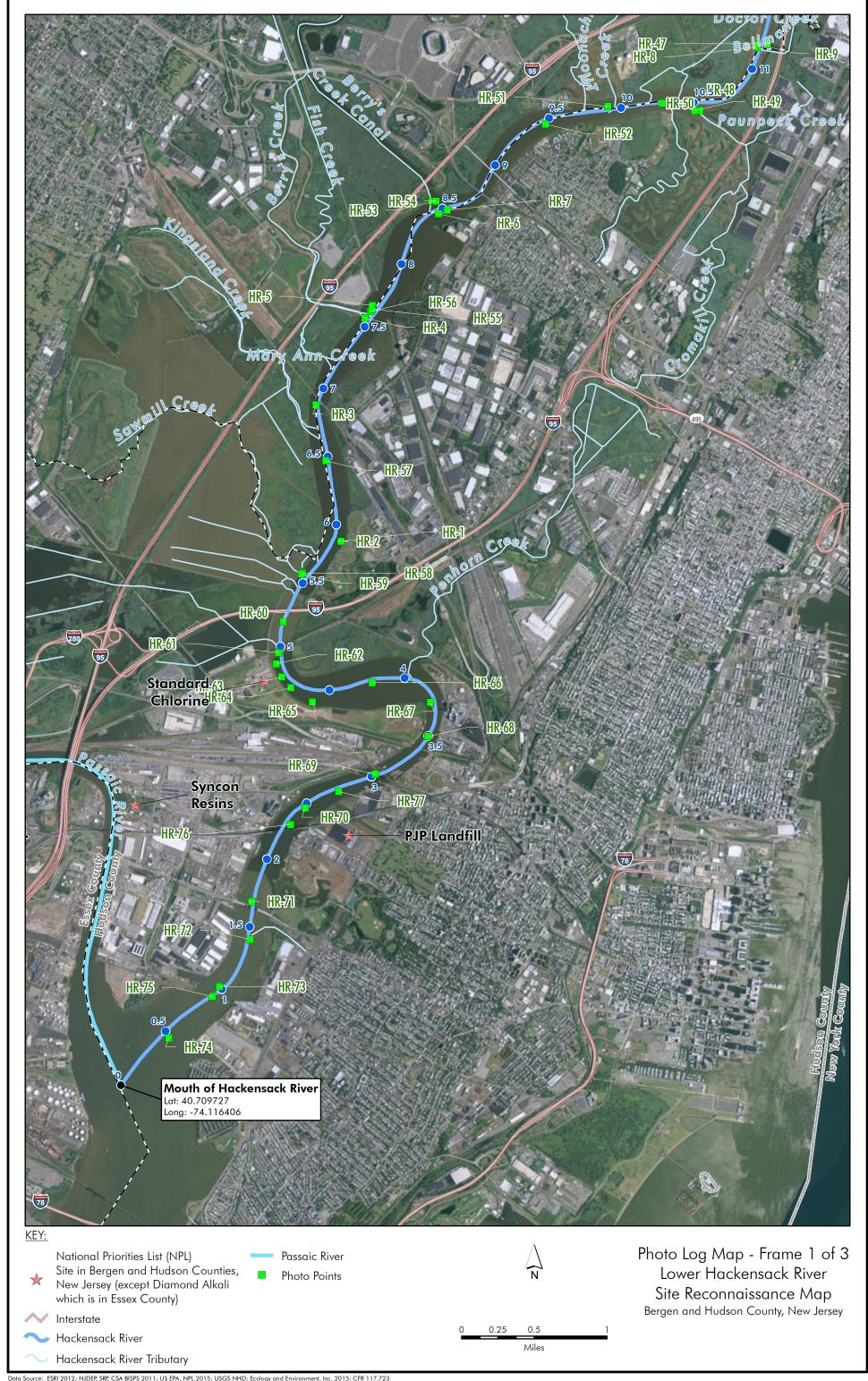
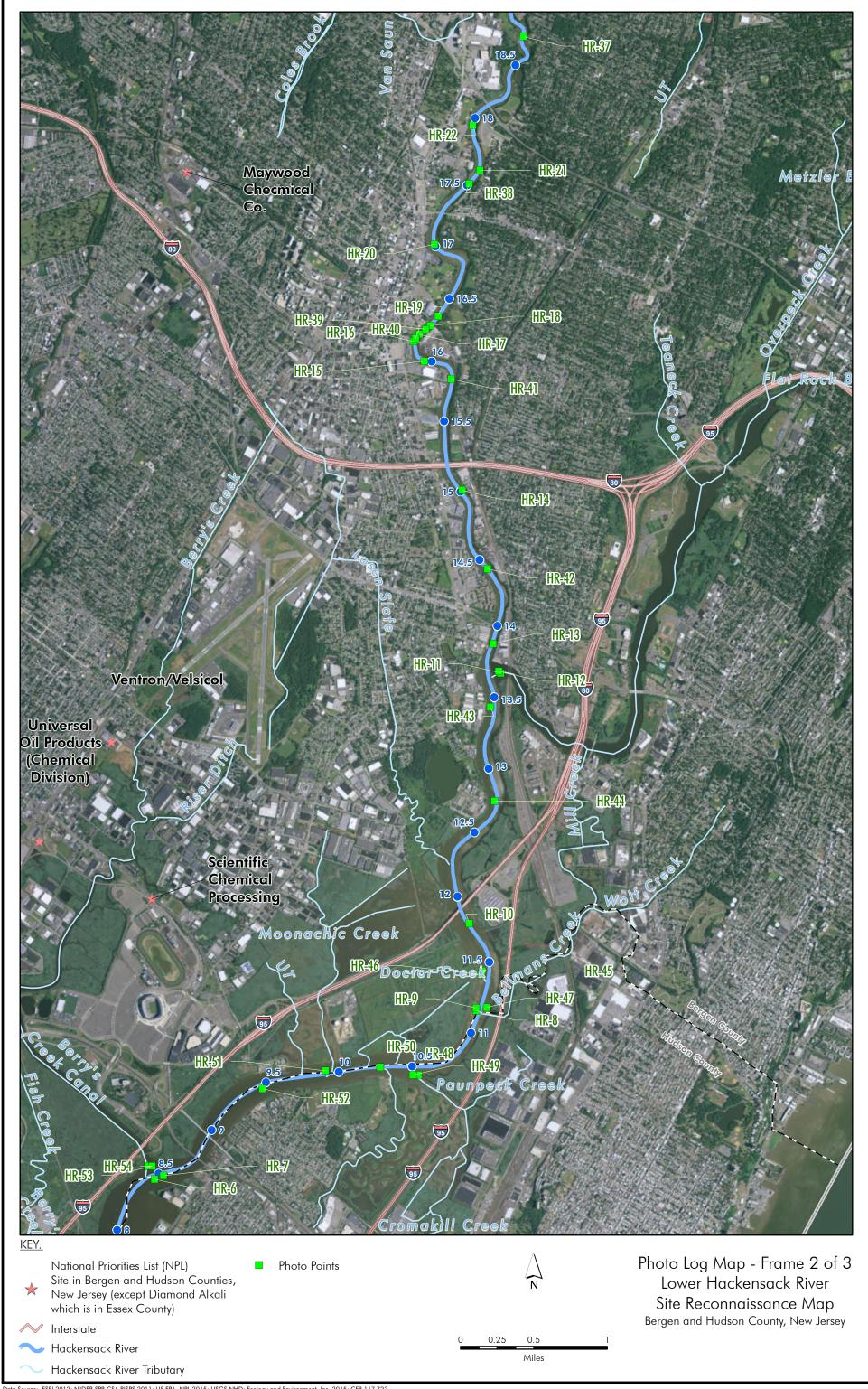


# **B** Photographic Documentation





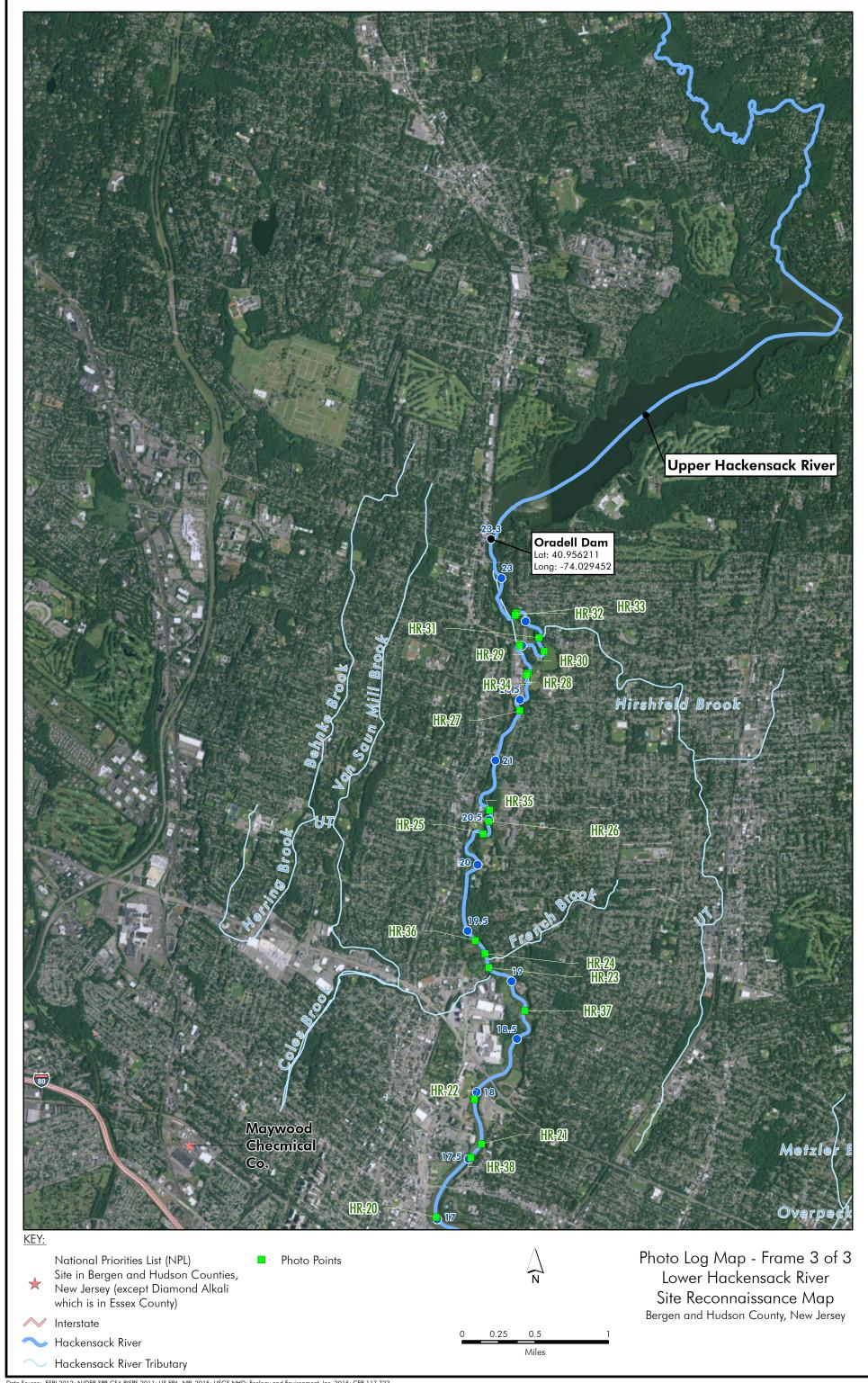




PHOTO LOCATION: HR-0.jpg

**DESCRIPTION:** EPAs 1999 16-foot SeaArk Model

MV1652 aluminum jon boat used for the Hackensack River

reconnaissance



PHOTO LOCATION: HR-1.jpg

**DESCRIPTION:** View upriver from Laurel Hill Co

Park boat ramp



PHOTO LOCATION: HR-2.jpg

**DESCRIPTION:** View downriver from Laurel Hill

Co Park boat ramp



PHOTO LOCATION: HR-3.jpg

**DESCRIPTION:** View upriver of railroad bridge

just north of Laurel Hill Co Park



PHOTO LOCATION: HR-4.jpg

**DESCRIPTION:** View of mouth of Berrys Creek

facing northwest



PHOTO LOCATION: HR-5.jpg

**DESCRIPTION:** View upriver of railroad bridge

northeast of Berrys Creek



PHOTO LOCATION: HR-6.jpg

**DESCRIPTION:** View to west of I95 road bridge and mouth of Berrys Creek Canal



PHOTO LOCATION: HR-7.jpg

**DESCRIPTION:** View upriver of Rt 3 bridge north

of Berry's Creek Canal



PHOTO LOCATION: HR-8.jpg

**DESCRIPTION:** View to east of mouth of Bellmans Creek



PHOTO LOCATION: HR-9.jpg

**DESCRIPTION:** View to northwest of Hackensack

Meadowlands on the west bank of the Hackensack River opposite

Bellmans Creek.



PHOTO LOCATION: HR-10.jpg

**DESCRIPTION:** View upriver of 195 road bridge



PHOTO LOCATION: HR-11.jpg

**DESCRIPTION:** View to east of mouth of

Overpeck Creek



PHOTO LOCATION: HR-12.jpg

**DESCRIPTION:** Closeup of Overpeck Creek

bridge



PHOTO LOCATION: HR-13.jpg

**DESCRIPTION:** View upriver of Rt 46/Winant

Avenue bridge north of Overpeck

Creek



PHOTO LOCATION: HR-14.jpg

**DESCRIPTION:** View upriver of I80 road bridge



PHOTO LOCATION: HR-15.jpg

**DESCRIPTION:** View upriver of Court Street/West

Ft Lee Road bridge in

Hackensack



PHOTO LOCATION: HR-16.jpg

**DESCRIPTION:** View upriver of submarine north

of Court Street/West Fort Lee

Road in Hackensack



PHOTO LOCATION: HR-17.jpg

**DESCRIPTION:** View upriver of railroad bridge

north of submarine in

Hackensack



PHOTO LOCATION: HR-18.jpg

**DESCRIPTION:** Closeup of railroad bridge north of submarine in Hackensack

PHOTO LOCATION: HR-19.jpg

**DESCRIPTION:** View upriver of Salem Street Extension road bridge, north of

railroad bridge in Hackensack



PHOTO LOCATION: HR-20.jpg

**DESCRIPTION:** View upriver of East Anderson

Street/Cedar Lane road bridge in

Hackensack



PHOTO LOCATION: HR-21.jpg

**DESCRIPTION:** View upriver of walking bridge at

Fairleigh Dickinson University



PHOTO LOCATION: HR-22.jpg

**DESCRIPTION:** View upriver of Route 4 road

bridge



PHOTO LOCATION: HR-23.jpg

**DESCRIPTION:** View upriver of Main Street road

bridge near Steuben House located on wesk bank



PHOTO LOCATION: HR-24.jpg

DESCRIPTION: View down river of New Road bridge



PHOTO LOCATION: HR-25.jpg

DESCRIPTION: View upriver just past ball field on west bank



PHOTO LOCATION: HR-26.jpg

DESCRIPTION: View to west of River Edge Boat Launch



**PHOTO LOCATION:** HR-27.jpg **DESCRIPTION:** View upriver of a log jam



**PHOTO LOCATION:** HR-28.jpg **DESCRIPTION:** View upriver of a log jam



PHOTO LOCATION: HR-29.jpg

DESCRIPTION: View upriver of Madison Ave road bridge



PHOTO LOCATION: HR-30.jpg

**DESCRIPTION:** View upriver of New Milford Ave

road bridge



PHOTO LOCATION: HR-31.jpg

**DESCRIPTION:** View downriver of pipe crossing the Hackensack River just south

of the mouth of Hirshfeld Brook



PHOTO LOCATION: HR-32.jpg

**DESCRIPTION:** View to north (upriver) of waterfall on another channel of the

Hackensack River



PHOTO LOCATION: HR-33.jpg

**DESCRIPTION:** View to west (upriver) of waterfall

on one of the channels of the

Hackensack River




PHOTO LOCATION: HR-34.jpg

**DESCRIPTION:** View downriver near River Mile

(RM) 21.7



PHOTO LOCATION: HR-35.jpg

**DESCRIPTION:** View downriver near RM 20.6



PHOTO LOCATION: HR-36.jpg

DESCRIPTION: View downriver near RM 19.2



PHOTO LOCATION: HR-37.jpg

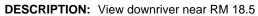




PHOTO LOCATION: HR-38.jpg

**DESCRIPTION:** View downriver near RM 17.3



PHOTO LOCATION: HR-39.jpg

**DESCRIPTION:** View downriver of Dillard Bridge



PHOTO LOCATION: HR-40.jpg

**DESCRIPTION:** View downriver of Dillard Bridge

sign



PHOTO LOCATION: HR-41.jpg

**DESCRIPTION:** View downriver near RM 15.8



PHOTO LOCATION: HR-42.jpg **DESCRIPTION:** View downriver near RM 14.5



PHOTO LOCATION: HR-43.jpg

**DESCRIPTION:** View downriver near RM 13.5



PHOTO LOCATION: HR-44.jpg

**DESCRIPTION:** View downriver near RM 12.8



PHOTO LOCATION: HR-45.jpg

**DESCRIPTION:** View to west of mouth of Doctor

Creek



PHOTO LOCATION: HR-46.jpg

**DESCRIPTION:** View downriver near RM 11.5



PHOTO LOCATION: HR-47.jpg

**DESCRIPTION:** View to east of mouth of

Bellmans Creek



PHOTO LOCATION: HR-48.jpg

**DESCRIPTION:** View to east of mouth of Croma

Kill Creek



PHOTO LOCATION: HR-49.jpg

**DESCRIPTION:** View downriver near RM 10.5



PHOTO LOCATION: HR-50.jpg

**DESCRIPTION:** View to south of mouth of Mill

Creek



PHOTO LOCATION: HR-51.jpg

**DESCRIPTION:** View to north of mouth of

Moonachie Creek



PHOTO LOCATION: HR-52.jpg

**DESCRIPTION:** View downriver near RM 9.5



PHOTO LOCATION: HR-53.jpg

**DESCRIPTION:** View to west of 195 road bridge

and mouth of Berrys Creek Canal




PHOTO LOCATION: HR-54.jpg

DESCRIPTION: View downriver near RM 8.5



**PHOTO LOCATION:** HR-55.jpg **DESCRIPTION:** View downriver near RM 7.5



PHOTO LOCATION: HR-56.jpg

**DESCRIPTION:** View to west of mouth of Berrys Creek



PHOTO LOCATION: HR-57.jpg

**DESCRIPTION:** View downriver near RM 6.5



PHOTO LOCATION: HR-58.jpg

**DESCRIPTION:** View to west of mouth of Sawmill

Creek



PHOTO LOCATION: HR-59.jpg

**DESCRIPTION:** View downriver near RM 5.5



PHOTO LOCATION: HR-60.jpg

**DESCRIPTION:** View downriver of railroad bridge

near RM 18



PHOTO LOCATION: HR-61.jpg

**DESCRIPTION:** View to south of Standard

Chlorine



PHOTO LOCATION: HR-62.jpg

**DESCRIPTION:** View to southeast of Standard

Chlorine



PHOTO LOCATION: HR-63.jpg

**DESCRIPTION:** View to southeast of Standard

Chlorine



PHOTO LOCATION: HR-64.jpg

**DESCRIPTION:** View to South of Standard

Chlorine



PHOTO LOCATION: HR-65.jpg

**DESCRIPTION:** View to east of Standard Chlorine

with the Power Plant in the

background



PHOTO LOCATION: HR-66.jpg

**DESCRIPTION:** View downriver near RM 4.2



PHOTO LOCATION: HR-67.jpg

**DESCRIPTION:** View to east of the power plant



PHOTO LOCATION: HR-68.jpg

**DESCRIPTION:** View downriver near RM 3.5



PHOTO LOCATION: HR-69.jpg

**DESCRIPTION:** View downriver of Newark-Jersey City Turnpike [Rt 7]



PHOTO LOCATION: HR-70.jpg

**DESCRIPTION:** View downriver of Routes 1/9

Pulaski Skyway near RM 2.5



PHOTO LOCATION: HR-71.jpg

**DESCRIPTION:** View downriver of of Routes 1/9

bypass road bridge near mouth of

Hackensack River



PHOTO LOCATION: HR-72.jpg **DESCRIPTION:** View downriver near RM 1.4





PHOTO LOCATION: HR-73.jpg

**DESCRIPTION:** View to south near mouth of Hackensack



PHOTO LOCATION: HR-74.jpg

**DESCRIPTION:** View to north of mouth of the Hackensack River



PHOTO LOCATION: HR-75.jpg

**DESCRIPTION:** View upriver near abandoned

bridge abutments



PHOTO LOCATION: HR-76.jpg

**DESCRIPTION:** View downriver of Routes 1/9

Pulaski Skyway Bridge



PHOTO LOCATION: HR-77.jpg

**DESCRIPTION:** View upriver of 3 bridges (railroad

bridge in foreground - railroad bridge in middle - and Newark-Jersey City Turnpike [Rt 7]) in

background