
## LOWER FRANKFORD CREEK WATERSHED U.S. EPA BROWNFIELDS AREA-WIDE PLAN

URBAN WATERS FEDERAL PARTNERSHIP// MARCH 24th, 2015









This project is funded by a grant from the U.S. Environmental Protection Agency



## **AGENDA**

- / EPA Area Wide Plan Overview
- / Development Decision Making Matrix
- / Delaware Avenue Extension
- / Open Space/Greenway Vision
- / Preliminary Concept Diagrams
- / Project Schedule

## **EPA AREA WIDE PLAN OVERVIEW**

## **EPA's Priority Performance Goals:**

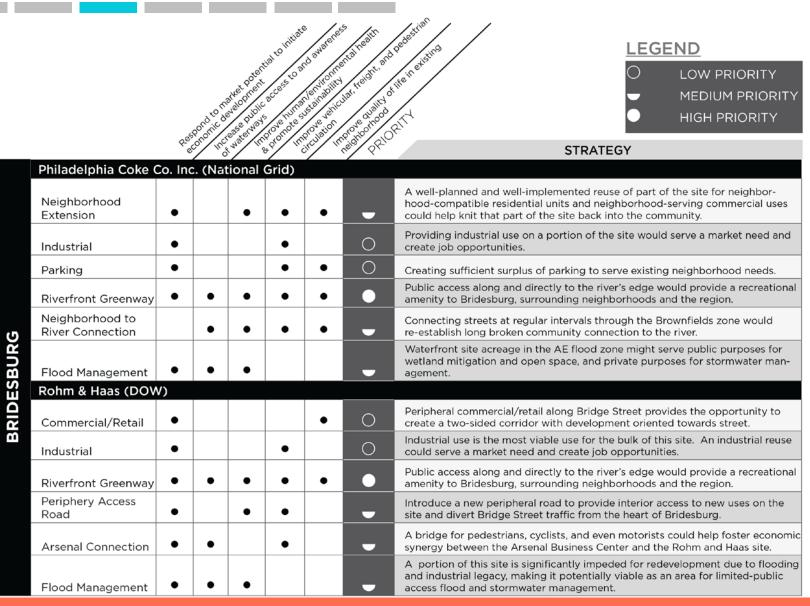
- / Goal 1: Clean Air and Global Climate Change
- / Goal 2: Clean and Safe Water
- / Goal 3: Land Preservation and Restoration
- / Goal 4: Healthy Communities
- / Goal 5: Compliance and Environmental Stewardship

## **EPA AREA WIDE PLAN OVERVIEW**

# Office of Brownfields and Land Revitalization (OBLR) Goals for Program:

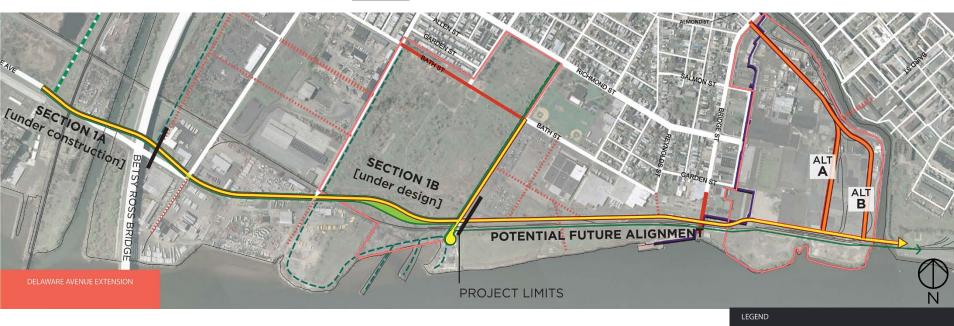
- / Establishing a "shared vision" for the redevelopment and clean-up of brownfields impacted areas
- / Identifying viable reuse strategies for brownfields
- / Identifying opportunities to strategically reuse or upgrade "dormant" infrastructure for new investment
- / Address environmental justice through urban waterways
- / Create a clear roadmap for implementation

## **DEVELOPMENT DECISION MAKING MATRIX**



LEGEND

## **DELAWARE AVE EXTENSION**



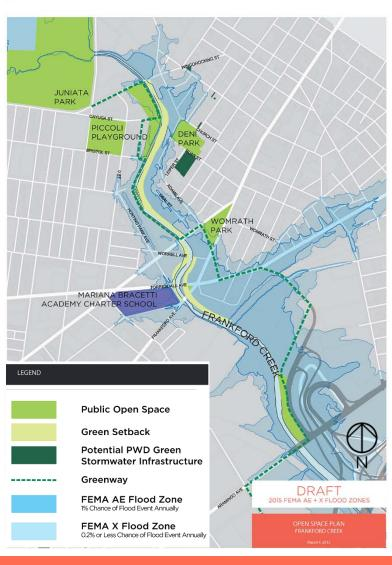
	Z (
LEGEND	
	Belt Line Railroad & Other Rail Lines North Delaware River Trail Alignment, Potential Delaware Avenue
	Alignment, Potential  Perimeter Road, Potential Alternatives
	Honeywell Elevated Pipeline
	Bike/Ped Connection
	Proposed New Local Roadway Future Connection, Potential
	Existing Roadway
	Interstate Improvements
	Catalyst Site

## **OPEN SPACE/GREENWAY VISION**

#### **/DELAWARE RIVERFRONT**




#### FRANKFORD CREEK



## PHILADELPHIA COKE CO. – ALT A

#### **ALTERNATIVE A**





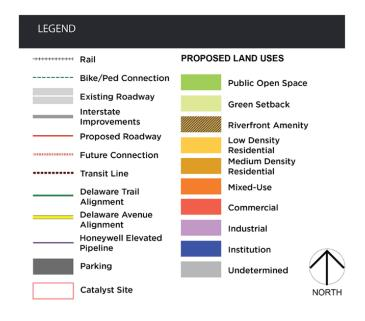




## PHILADELPHIA COKE CO. – ALT B

#### **ALTERNATIVE B**














## DOW - ALT A

#### **ALTERNATIVE** A






## **DOW - ALT B**

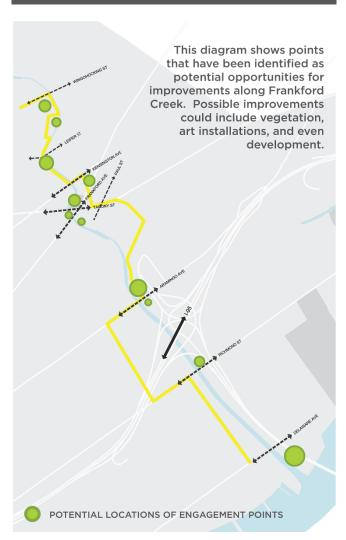
#### **ALTERNATIVE B**





## FRANKFORD CREEK UPPER REACH

#### POTENTIAL CREEK ENGAGEMENT POINTS













## PROJECT SCHEDULE

/ A summary of the February community meeting, and preliminary DRAFT materials, are available for public review on the project web site:

## www.frankfordcreekbrownfields.com

- / Public comments were requested by March 20<sup>th</sup>.
- / A community meeting is tentatively scheduled for May 20<sup>th</sup> to present a final DRAFT report.
- / The final U.S. EPA Lower Frankford Creek Watershed Brownfields Area-Wide Plan is scheduled to be completed by mid-summer, 2015.