THE DELAWARE RIVER WATERFRONT CORPORATION





DRWC'S DUAL MISSION

Planning / Development

- Design and build high quality public parks, open space and other public amenities, including recreational trails and ecological restoration projects
- Promote and support high quality private investment in new development, including residential, commercial, entertainment, and light industrial
- Connect waterfront to adjacent neighborhoods with new streetscapes, signage, and dramatic lighting schemes

Programming

- Build on existing, highly successful year-round public events program at Penn's Landing and Festival Pier
- Complement DRWC's development mission by generating more demand for and excitement about the riverfront



MASTER PLAN PROJECT AREA





PARKS EVERY HALF MILE



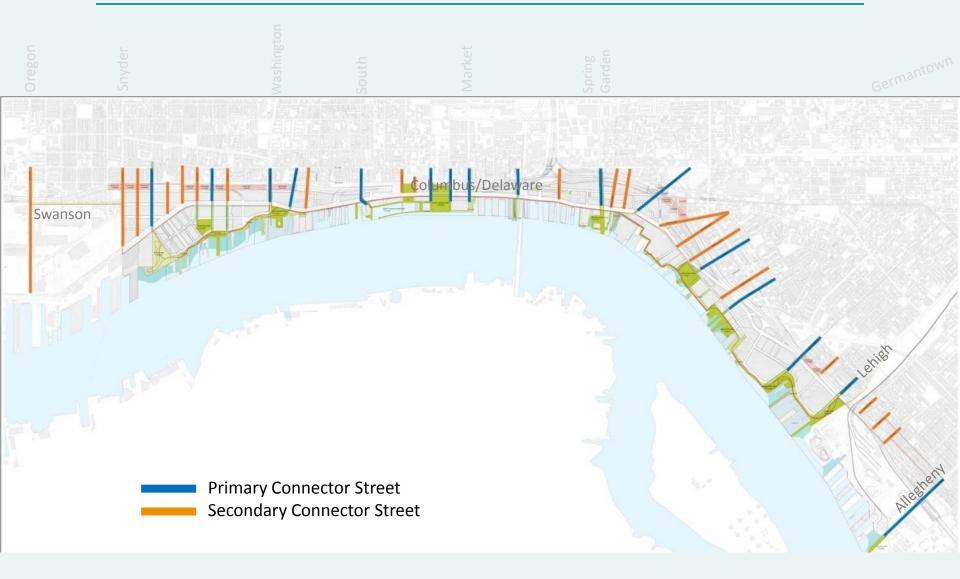


MULTI-MODAL WATERFRONT TRAIL NETWORK





CONNECTOR STREET IMPROVEMENTS





RACE STREET PIER (OPENED MAY 2011)





WASHINGTON AVENUE PIER (OPENED AUGUST 2014)






PIER 68 (PLANNED OPENING SUMMER 2015)





RACE STREET CONNECTOR (OPENED OCTOBER 2011)





SPRING GARDEN STREET CONNECTOR (OPENING SUMMER 2015)





COLUMBIA AVENUE CONNECTOR (OPENING 2017)





PENN STREET TRAIL (OPENED JUNE 2013)

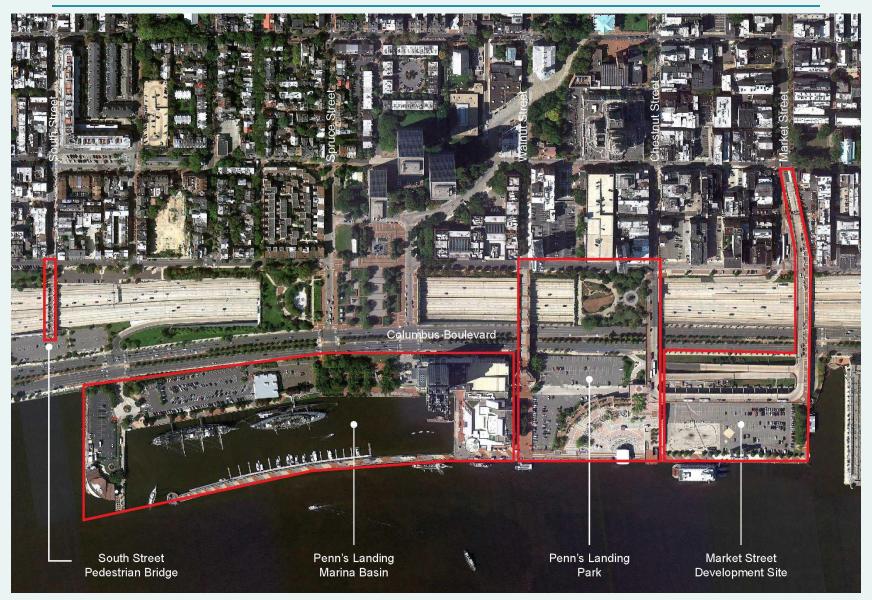




DELAWARE RIVER TRAIL SOUTH



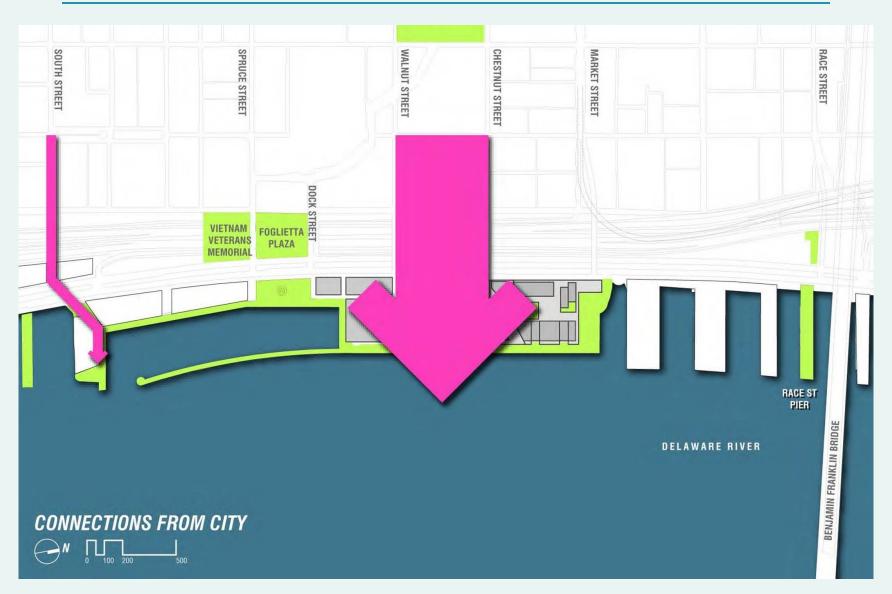




















Basin Park Looking North





Basin Park Looking West





Summer at Penn's Landing Park Looking East





Winter at Penn's Landing Park Looking East





The Gardens at Penn's Landing Park Looking East





Penn's Landing Park Looking West





Night Time at Penn's Landing Park Looking West









Penn's Landing Park From the Corner of Front and Chestnut





The New South Street Pedestrian Bridge, Looking East





Columbus Boulevard at Walnut Street, Looking North







FESTIVAL PIER REDEVELOPMENT









