

# Air Pollutant Emissions Modeling and Analysis for the Three-State Air Quality Study

#### Z. Adelman, M. Omary, D. Yang

Center for Environmental Modeling for Policy Development University of North Carolina – Institute for the Environment

#### R. Morris

**ENVIRON International Corporation** 

#### T. Moore

Western States Air Resources Council

Presented at the 21<sup>st</sup> International Emission Inventory Conference April 14-16, 2015 – San Diego, CA









# Air Pollutant Emissions Modeling and Analysis for the Western States Air Quality Study

#### Z. Adelman, M. Omary, D. Yang

Center for Environmental Modeling for Policy Development University of North Carolina – Institute for the Environment

#### R. Morris

**ENVIRON International Corporation** 

#### T. Moore

Western States Air Resources Council

Presented at the 21<sup>st</sup> International Emission Inventory Conference April 14-16, 2015 – San Diego, CA







# Western States Air Quality Study

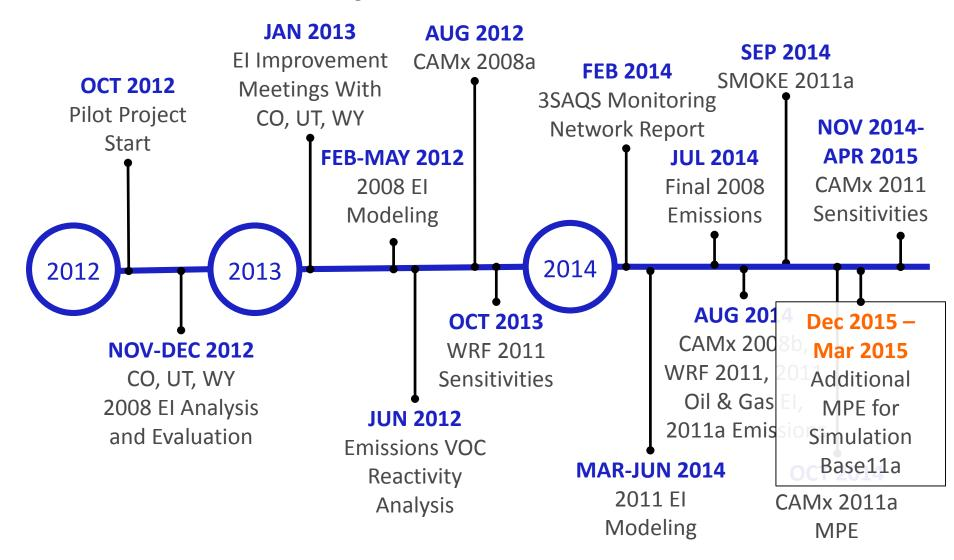
- Assess environmental impacts related to oil and gas development and production
- Develop and distribute standardized and transparent databases and modeling platforms for National Environmental Policy Act (NEPA) Environmental Impact Assessments
- Federal and state cooperators
  - USFS, BLM, NPS, EPA Region 8, CDPHE, UTDEQ, WYDEQ







# **Project Timeline**









### **Major Deliverables**

- Modeling Platforms
  - Modeling input/output data, software, and scripts
  - 2008 version A and B
    - SMOKE and CAMx
    - Base and Future Year (2020)
  - 2011 version A
    - WRF, SMOKE, and CAMx
    - Base and Future Year (2020)
  - 2104 in development

- Emissions
  - 2011 O&G inventory
  - Data updates for 3-state sources
  - 2008, 2011, 2020 inventories
    - Fusion of NEI and 3-state inventories
- Monitoring Network Assessment







### **Major Deliverables**

- Key Analysis Products
  - Inventory comparisons
  - VOC reactivity analysis
  - Model performance evaluations
    - CAMx 2008
    - WRF 2011
    - CAMx 2011
  - Methane inventory analysis

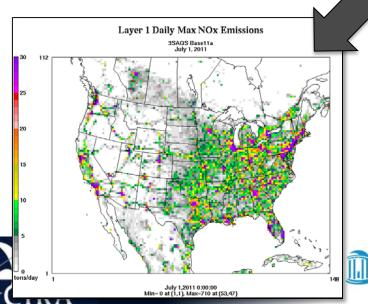
- Modeling Sensitivities
  - Boundary conditions
  - US background air quality
  - Ammonia emissions
  - Oil and gas emissions
  - Winter ozone

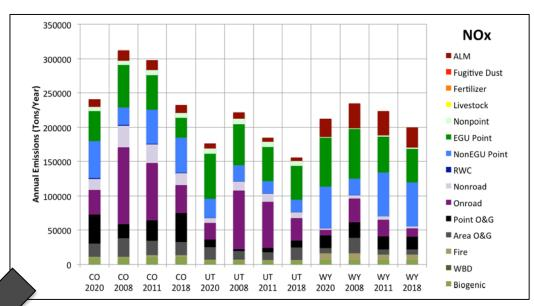


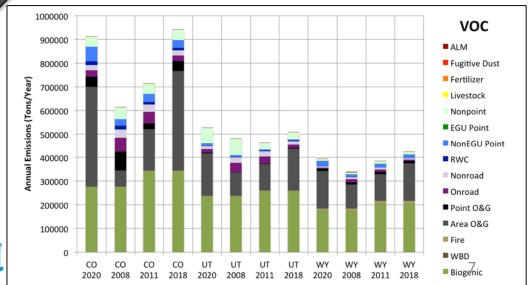




- New 2011 O&G El
- 2008 > 2011 > 2020
  - Trends vary by state/sector/pollutant
  - General decrease in emissions through time
  - Exception is VOC from O&G sources







- Collaboration with CO, UT, WY state DAQs to obtain data, review emissions, and get feedback on protocols/evaluations
- Updates to key sectors/pollutants
  - Agricultural NH3 point CAFO locations used to improve the spatial allocation of livestock emissions
  - On-road mobile link-based VMT from CO used to improve spatial allocation of on-road mobile sources in CO
  - Review of 3SAQS updates to temporal and chemical speciation profiles for nonroad and nonpoint sources
  - Updated oil and gas source inventories for base and future years







### Oil and Gas Emissions Development Activities

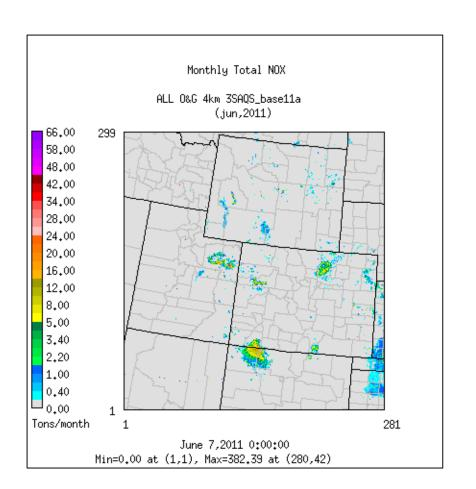
- 2011 base year inventories developed for all major basins in the 3 states
  - Uinta (UT)
  - Piceance (CO)
  - D-J (CO)
  - All Wyoming Basins (WY)
  - Raton Basin (CO/NM)
  - Paradox Basin (UT)
  - South San Juan Basin (NM)
- 2020 projections developed for all basins
- 2011/2020 emissions processed through SMOKE and model-ready

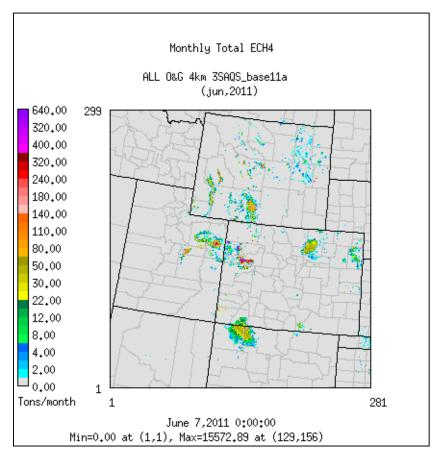






#### **Example Processed and Gridded O&G Emissions**



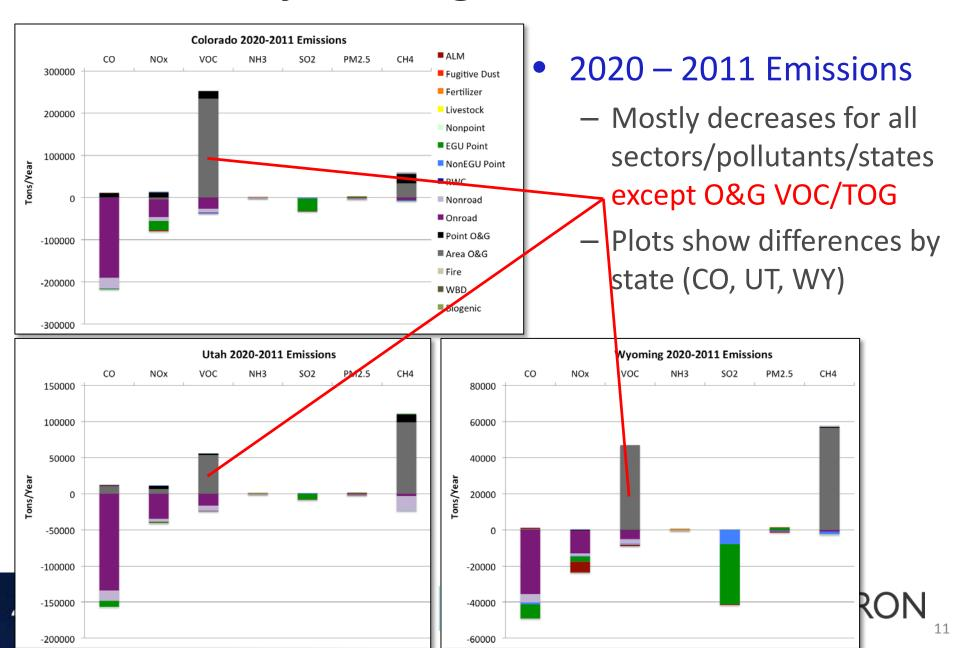


June 2011 gridded oil and gas emissions in 4-km modeling domain









# **Emissions Modeling Report**

- Detailed description of 3SAQS 2008 and 2011 emissions modeling platforms
  - Data sources
  - Data preparation
  - Modeling
- Summaries by state (and county for 2011)
- Inventory comparisons
  - 2008 vs 2011
  - Base vs future
- Analysis of the inventory changes from 2008 to 2011
- Available on the Data Warehouse







Other RWC.

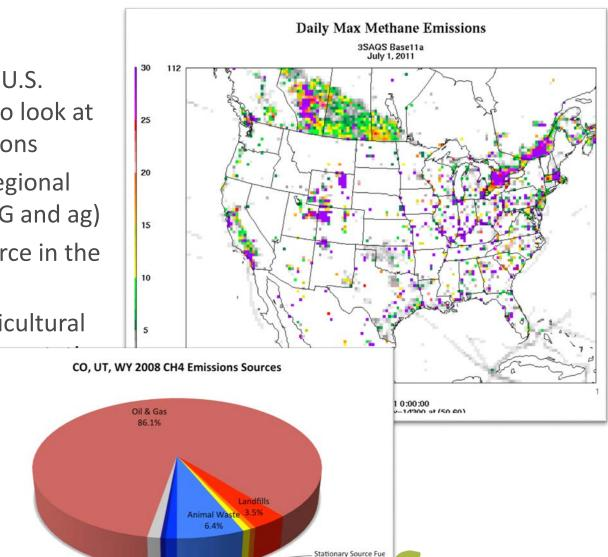
Mobile Sources

#### Methane

- 3SAQS one of the first U.S.
   regional CTM studies to look at active methane emissions
- Tracer for important regional emissions sectors (O&G and ag)
- O&G is the largest source in the current inventory

Missing significant agricultural

sources: enteric and livestock



Combustion

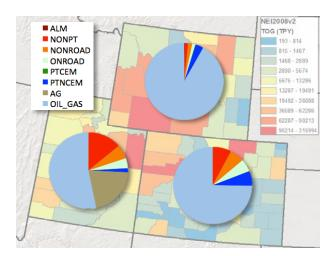
**Industrial Processes** 

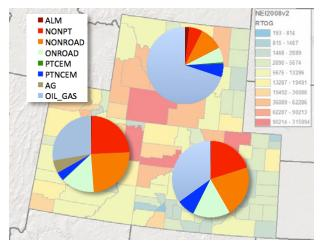
0.7%



### Emissions Reactivity

- Reactivity-based analysis of inventories focuses on sources with greatest ozone formation potential
- Different sources are dominant using reactivity weighting vs. massbased analysis
- Reactivity analysis is dependent on validity of inventory and chemical speciation





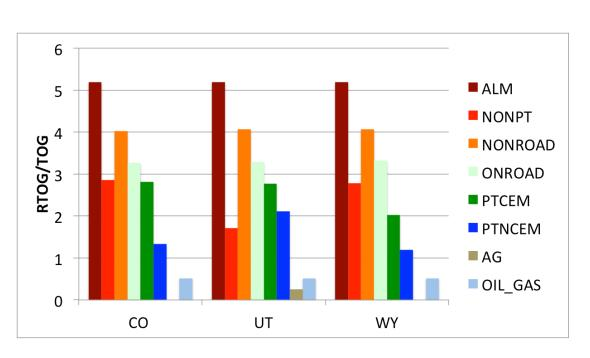


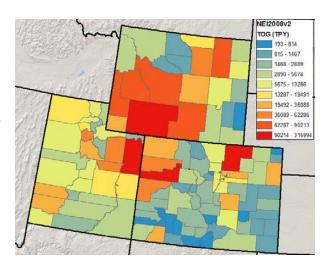


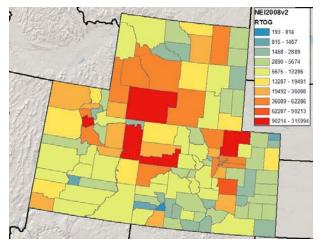


### **Emissions Reactivity**

RTOG = TOG \* Profile Total MIR RTOG/TOG = Relative emission reactivity













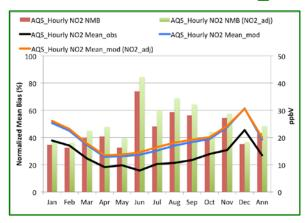
### 3SAQS Base 2011a MPE

2-slide summary of 2011a MPE

Summer O<sub>3</sub> OK-

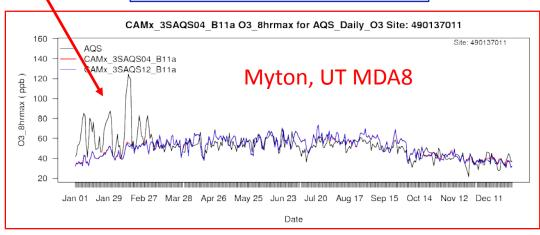
Too little winter O<sub>3</sub>

Too much NO<sub>2</sub>



Colorado AQS NO<sub>2</sub>











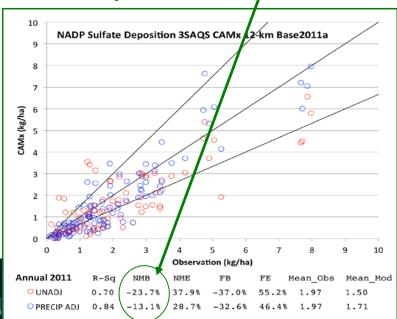
### 3SAQS Base 2011a MPE

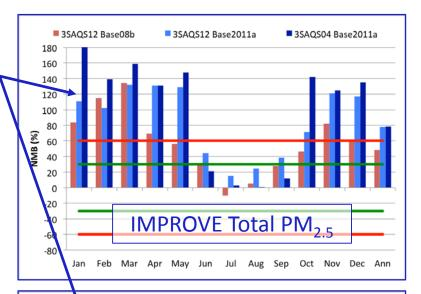
ONMENT

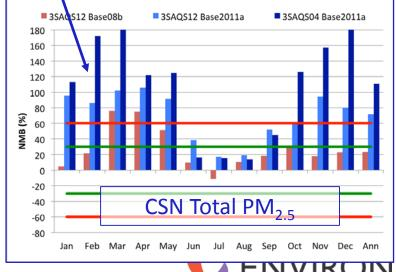
High seasonal PM<sub>2.5</sub> bias.

 PM performance issues with all species

Wet deposition too low







# **Garfield County, CO VOCs**

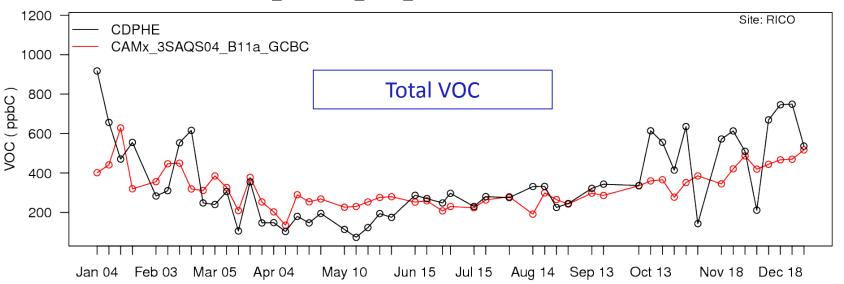
- 4 Locations in Garfield County with speciated VOC measurements in 2011 (monitor map)
  - Parachute (PACO) small urban location, close to
     O&G development/production; transportation hub
  - Rifle (RICO) urban center, close to O&G development/production; industrial hub
  - Bell-Melton (BRCO) rural site, near O&G development locations
  - Battlement Mesa (BMCO) rural site, near large natural gas development locations





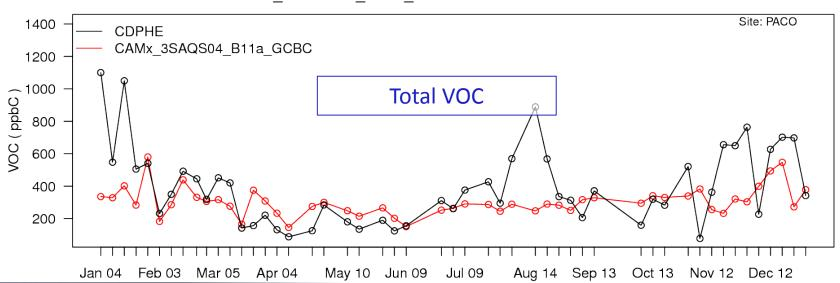


#### CAMx\_3SAQS04\_B11a\_GCBC VOC for CDPHE Site: RICO



Date

CAMx\_3SAQS04\_B11a\_GCBC VOC for CDPHE Site: PACO

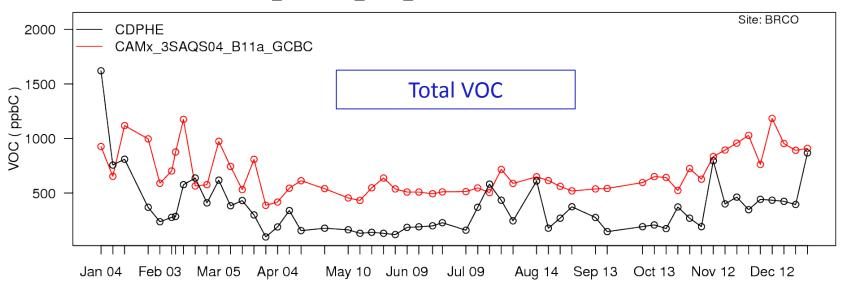




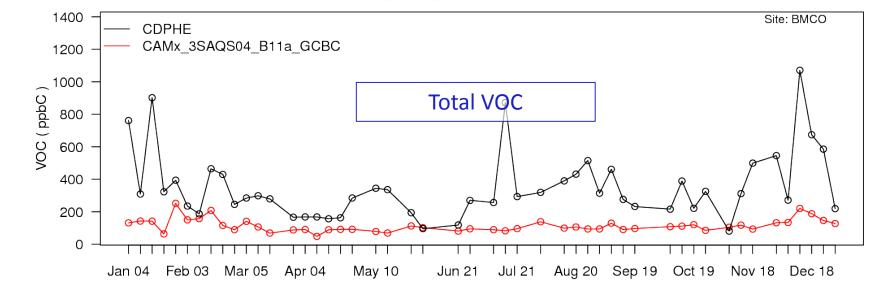




#### CAMx\_3SAQS04\_B11a\_GCBC VOC for CDPHE Site: BRCO



CAMx\_3SAQS04\_B11a\_GCBC VOC for CDPHE Site: BMCO

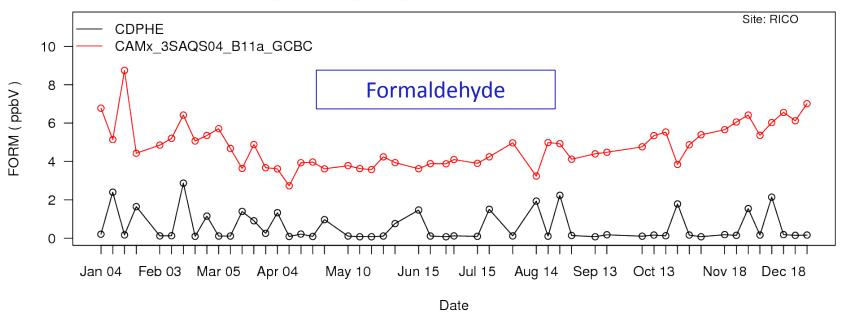




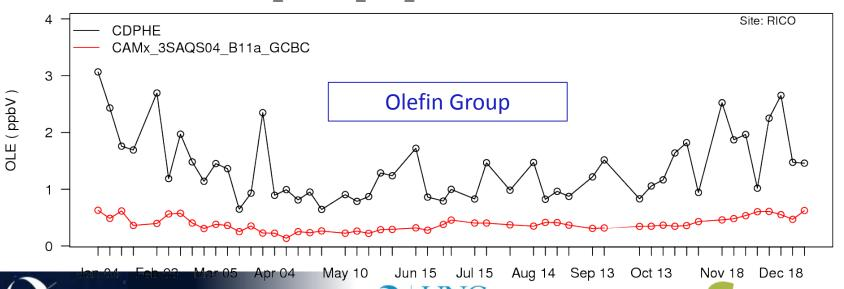




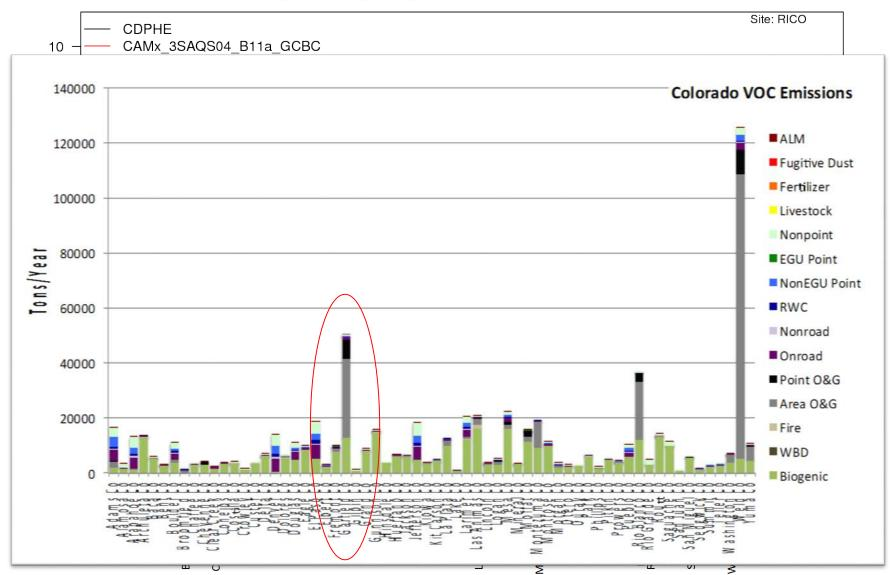
#### CAMx\_3SAQS04\_B11a\_GCBC FORM for CDPHE Site: RICO



#### CAMx\_3SAQS04\_B11a\_GCBC OLE for CDPHE Site: RICO



#### CAMx\_3SAQS04\_B11a\_GCBC FORM for CDPHE Site: RICO

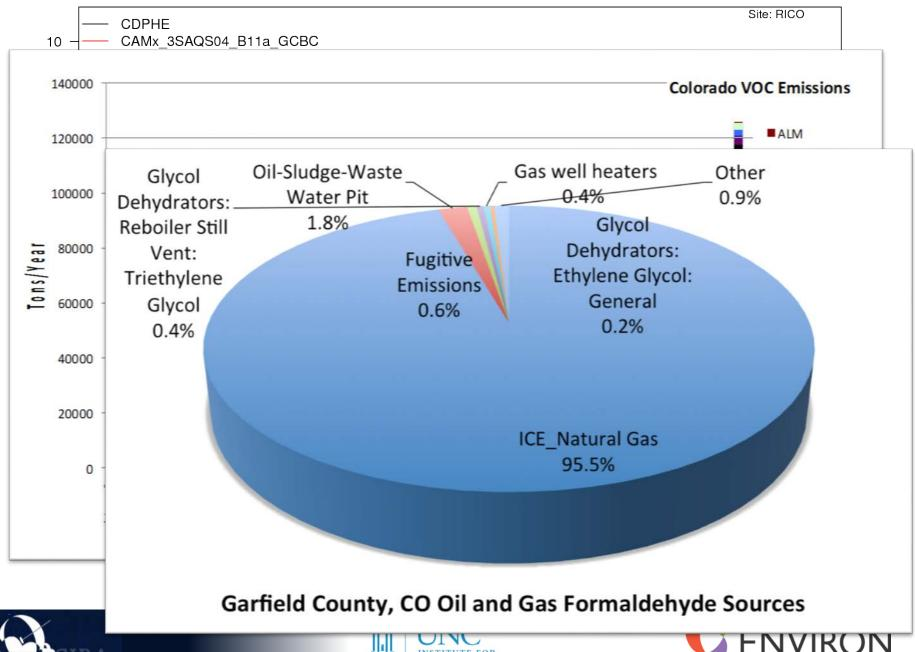








#### CAMX 3SAQS04 B11a GCBC FORM for CDPHE Site: RICO



## http://views.cira.colostate.edu/tsdw



Performance Evaluation

