

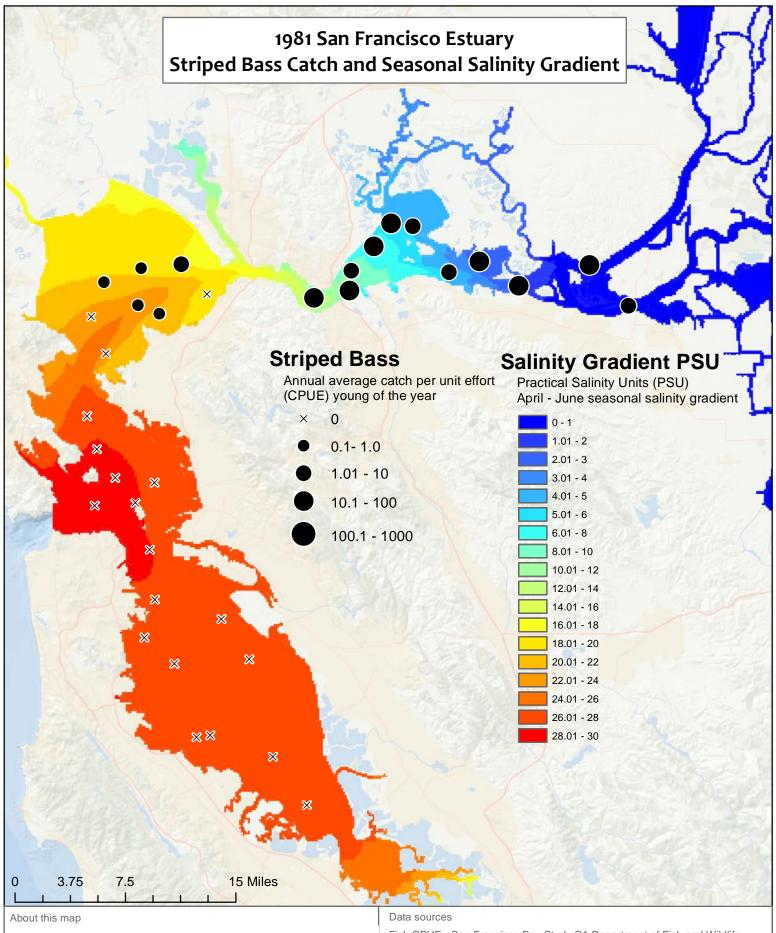
beneath the annual average CPUE of striped bass young of the year for each monitoring station in the SF Bay Study mid-water trawl, consistent with the salinity-abundance relationship published in Kimmerer (2002), Marine Ecology and Progress Series 243: 39-55.

and the Interagency Ecological Program

Salinity Gradient - Coarse-grid version of UnTRIM San Francisco Bay-Delta Model, Delta Modeling Associates

Basemap - ESRI, DeLorme, BEBCO, NAANGDC, & others

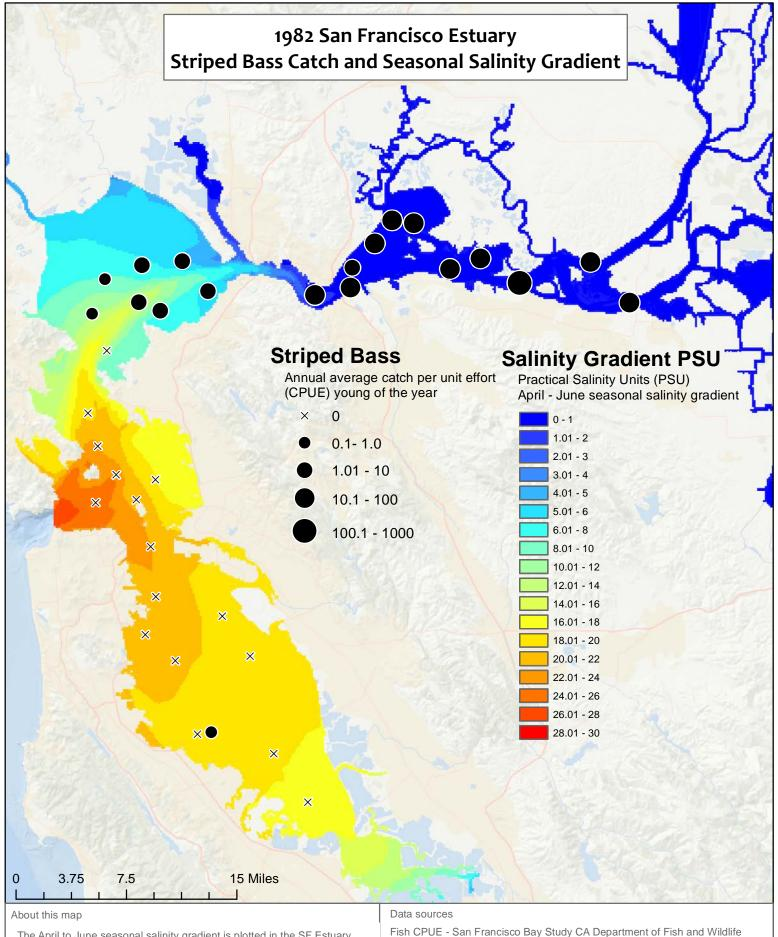
Esri, DeLorme, GEBCO, NOAA NGDC, and other contributors



Fish CPUE - San Francisco Bay Study CA Department of Fish and Wildlife and the Interagency Ecological Program

Salinity Gradient - Coarse-grid version of UnTRIM San Francisco Bay-Delta Model, Delta Modeling Associates

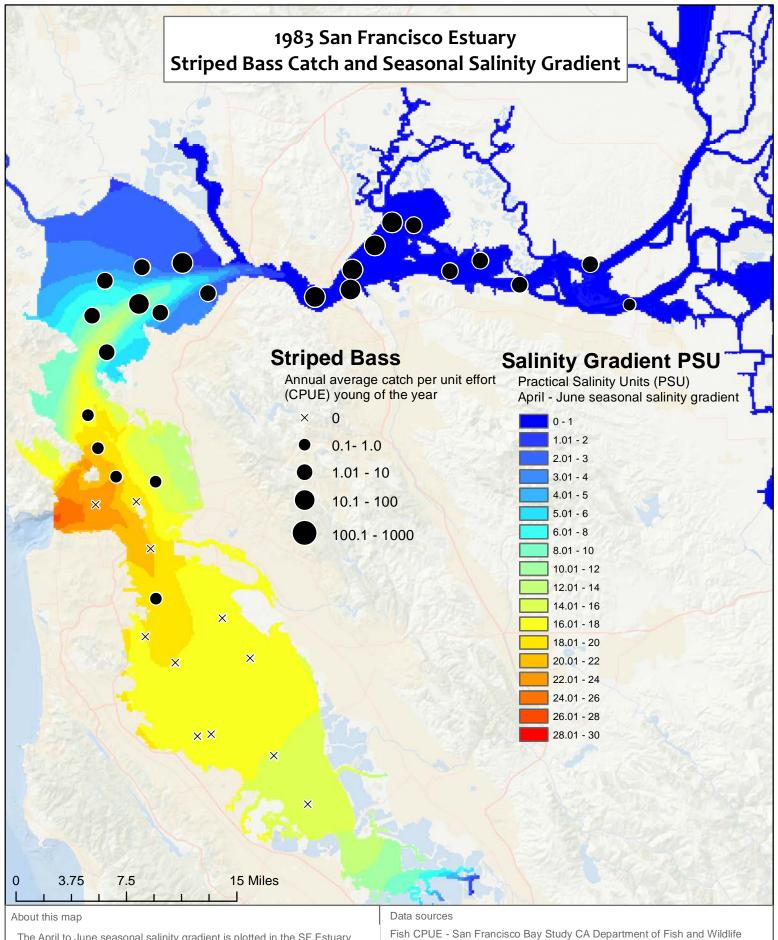
Basemap - ESRI, DeLorme, BEBCO, NAANGDC, & others



and the Interagency Ecological Program

Salinity Gradient - Coarse-grid version of UnTRIM San Francisco Bay-Delta Model, Delta Modeling Associates

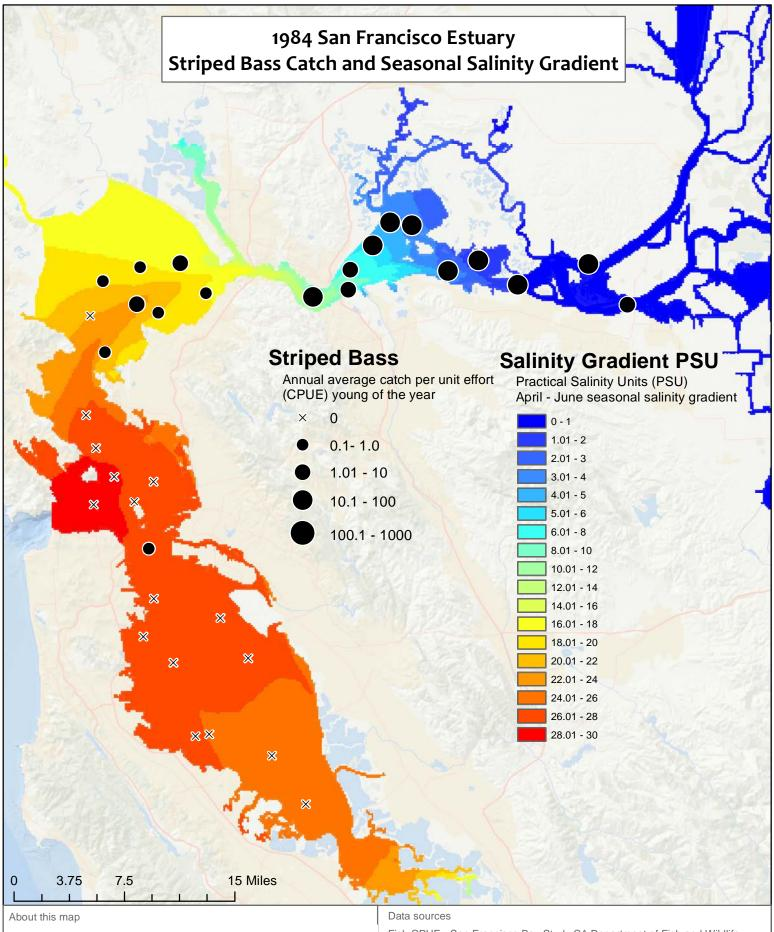
Basemap - ESRI, DeLorme, BEBCO, NAANGDC, & others



and the Interagency Ecological Program

Salinity Gradient - Coarse-grid version of UnTRIM San Francisco Bay-Delta Model, Delta Modeling Associates

Basemap - ESRI, DeLorme, BEBCO, NAANGDC, & others



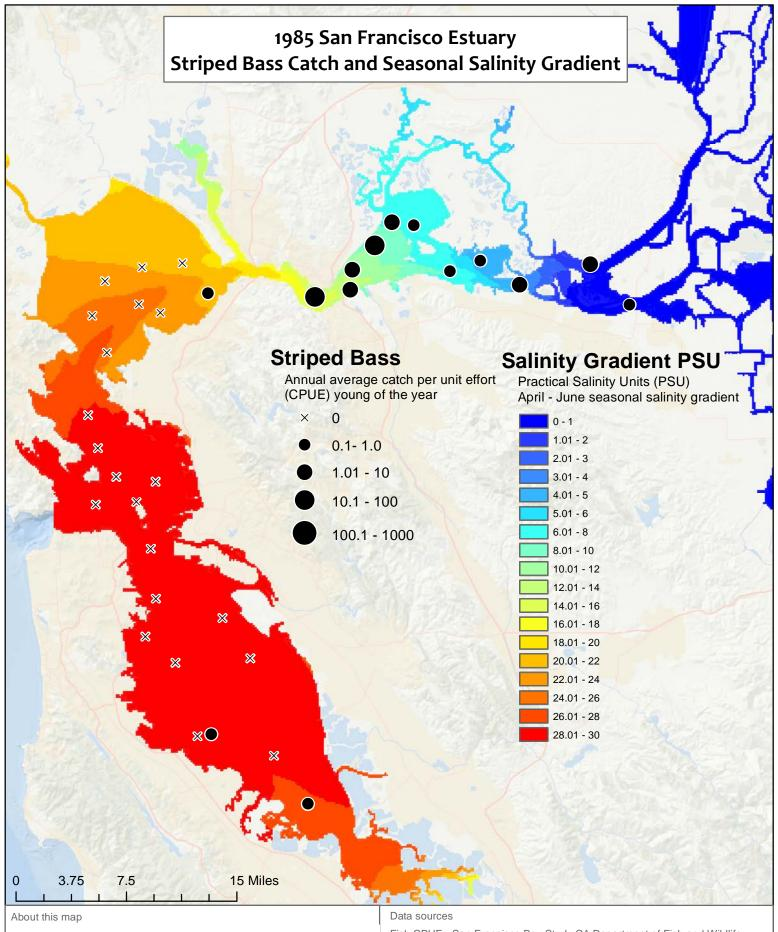
Fish CPUE - San Francisco Bay Study CA Department of Fish and Wildlife and the Interagency Ecological Program

Salinity Gradient - Coarse-grid version of UnTRIM San Francisco Bay-Delta Model, Delta Modeling Associates

Basemap - ESRI, DeLorme, BEBCO, NAANGDC, & others

WTR1502244.7

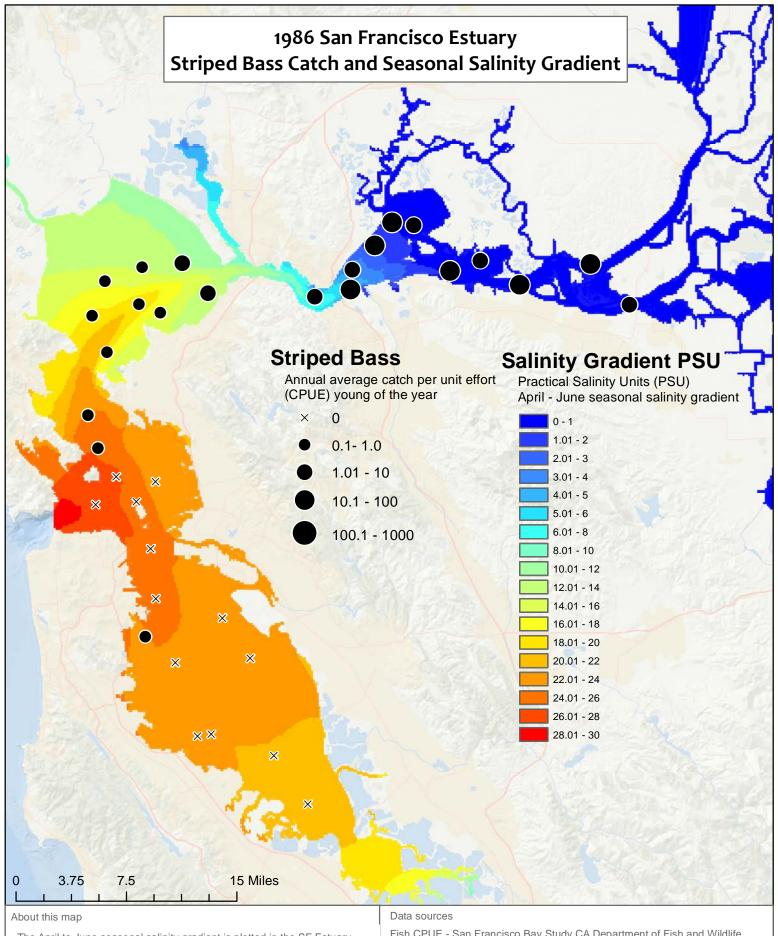
E. Foresman 7/13/2015



Fish CPUE - San Francisco Bay Study CA Department of Fish and Wildlife and the Interagency Ecological Program

Salinity Gradient - Coarse-grid version of UnTRIM San Francisco Bay-Delta Model, Delta Modeling Associates

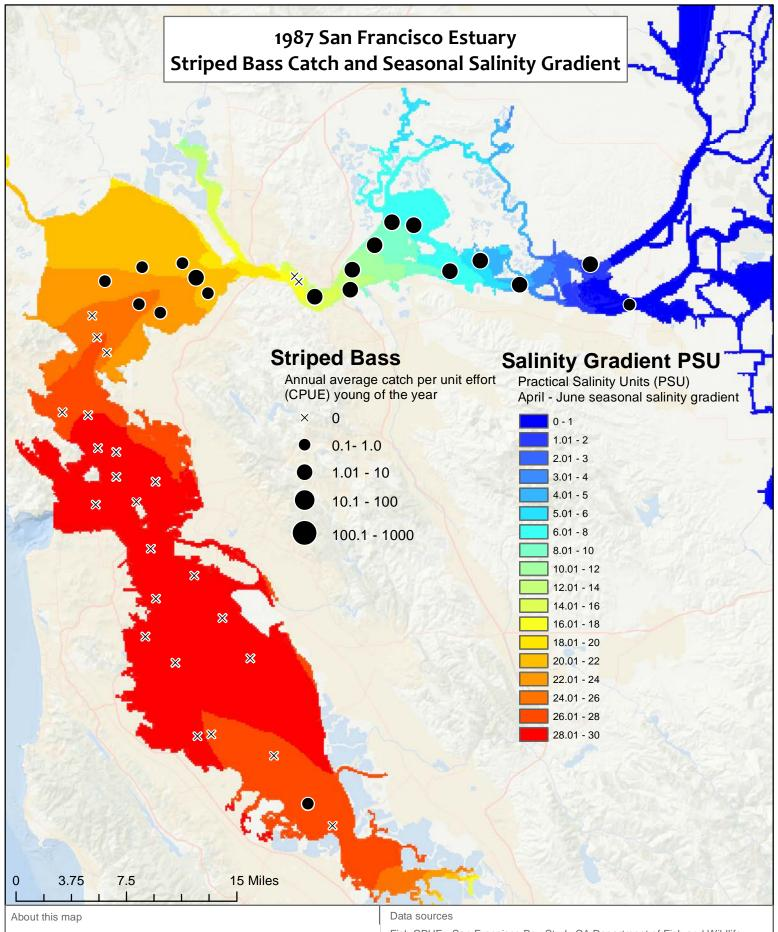
Basemap - ESRI, DeLorme, BEBCO, NAANGDC, & others



Fish CPUE - San Francisco Bay Study CA Department of Fish and Wildlife and the Interagency Ecological Program

Salinity Gradient - Coarse-grid version of UnTRIM San Francisco Bay-Delta Model, Delta Modeling Associates

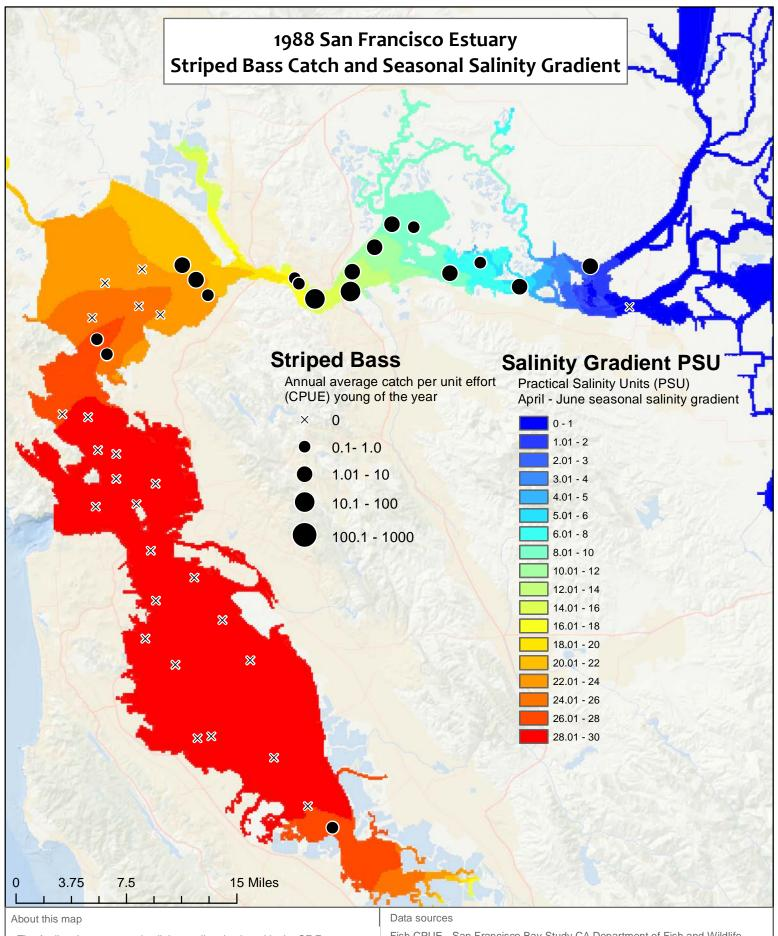
Basemap - ESRI, DeLorme, BEBCO, NAANGDC, & others



Fish CPUE - San Francisco Bay Study CA Department of Fish and Wildlife and the Interagency Ecological Program

Salinity Gradient - Coarse-grid version of UnTRIM San Francisco Bay-Delta Model, Delta Modeling Associates

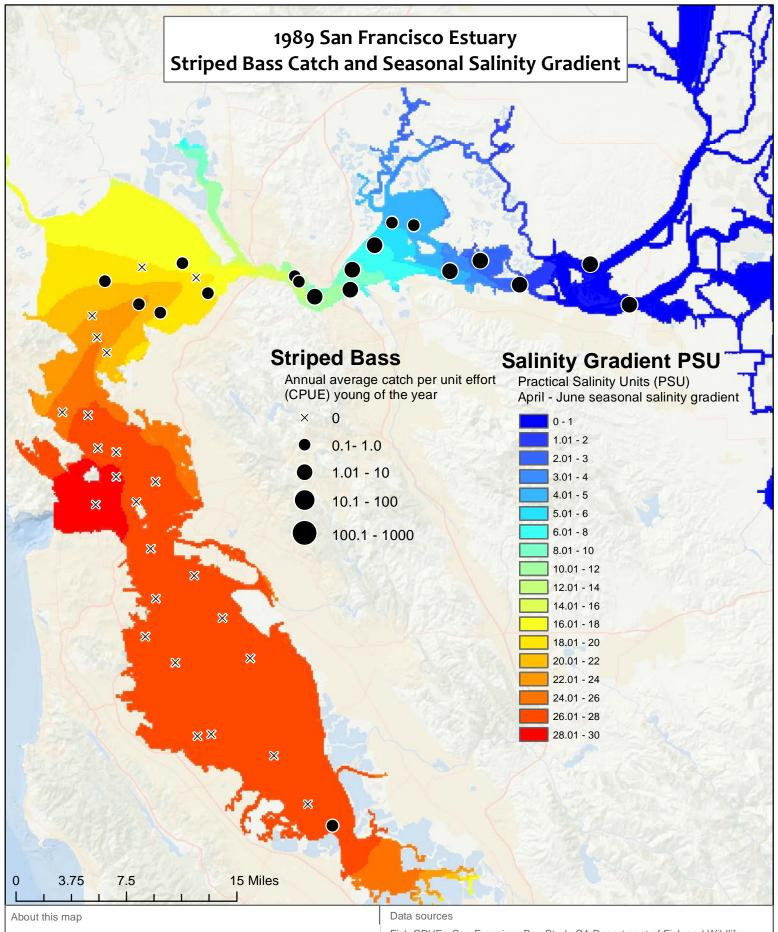
Basemap - ESRI, DeLorme, BEBCO, NAANGDC, & others



Fish CPUE - San Francisco Bay Study CA Department of Fish and Wildlife and the Interagency Ecological Program

Salinity Gradient - Coarse-grid version of UnTRIM San Francisco Bay-Delta Model, Delta Modeling Associates

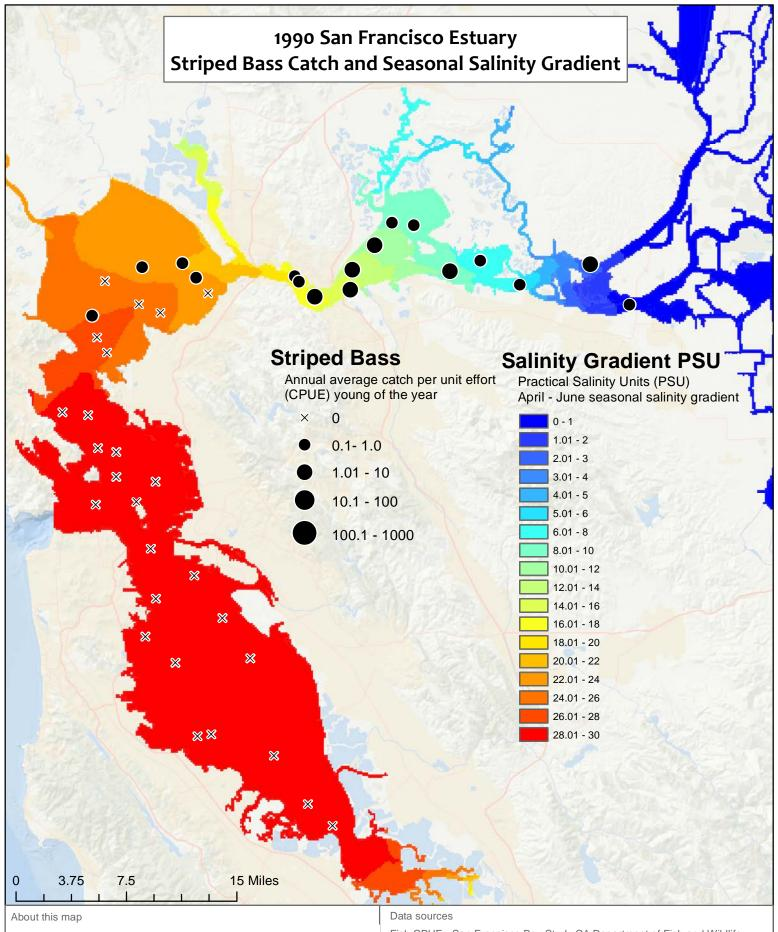
Basemap - ESRI, DeLorme, BEBCO, NAANGDC, & others



Fish CPUE - San Francisco Bay Study CA Department of Fish and Wildlife and the Interagency Ecological Program

Salinity Gradient - Coarse-grid version of UnTRIM San Francisco Bay-Delta Model, Delta Modeling Associates

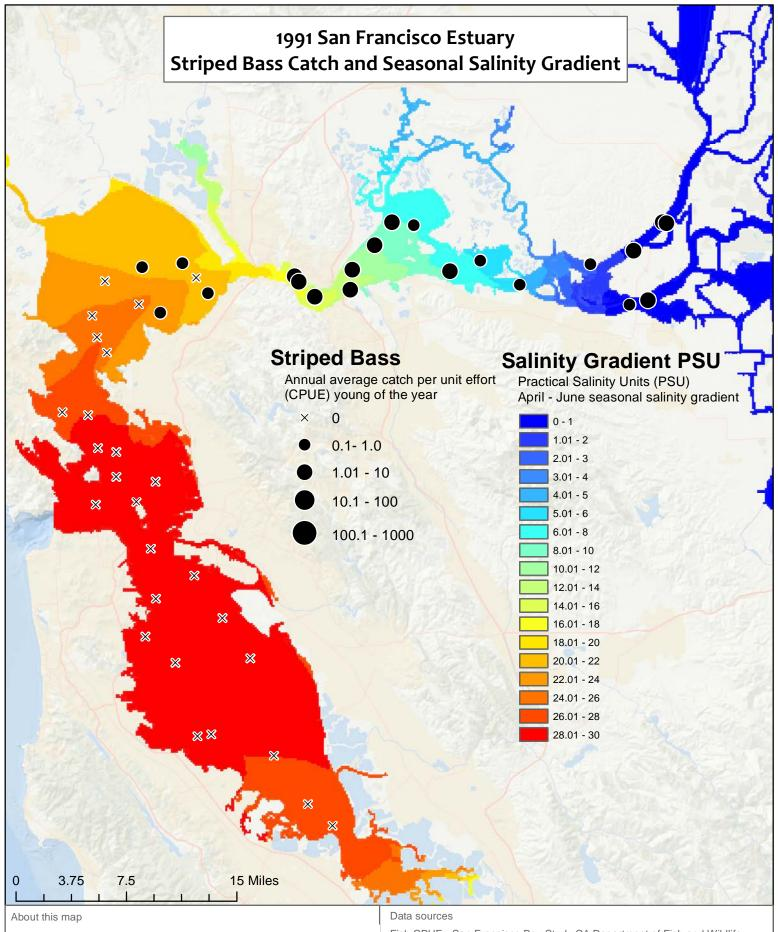
Basemap - ESRI, DeLorme, BEBCO, NAANGDC, & others



Fish CPUE - San Francisco Bay Study CA Department of Fish and Wildlife and the Interagency Ecological Program

Salinity Gradient - Coarse-grid version of UnTRIM San Francisco Bay-Delta Model, Delta Modeling Associates

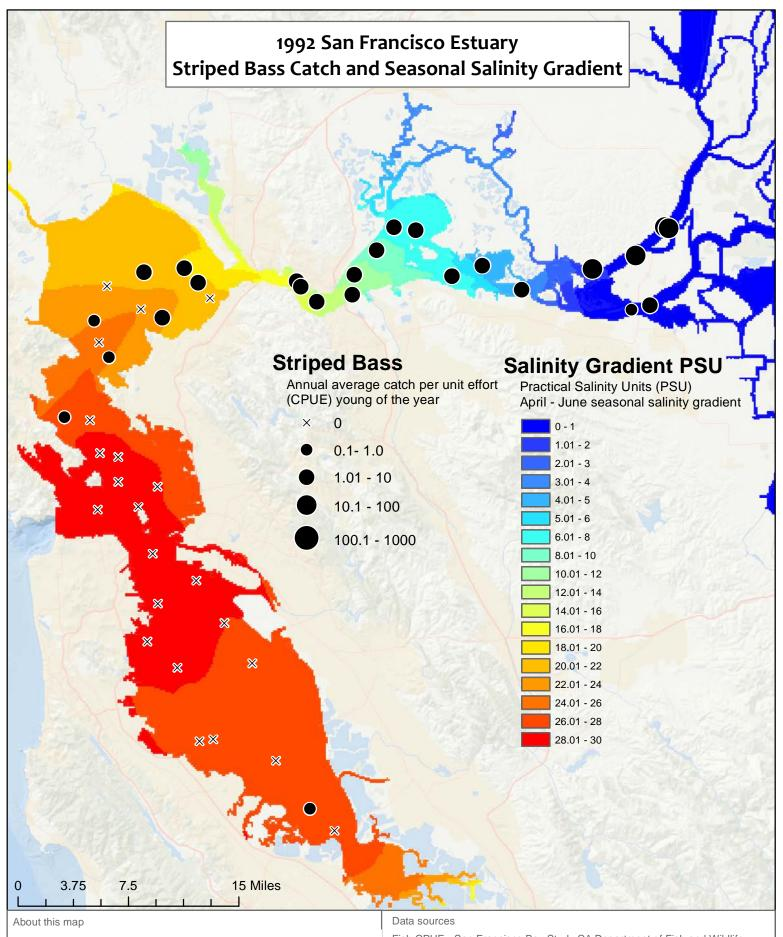
Basemap - ESRI, DeLorme, BEBCO, NAANGDC, & others



Fish CPUE - San Francisco Bay Study CA Department of Fish and Wildlife and the Interagency Ecological Program

Salinity Gradient - Coarse-grid version of UnTRIM San Francisco Bay-Delta Model, Delta Modeling Associates

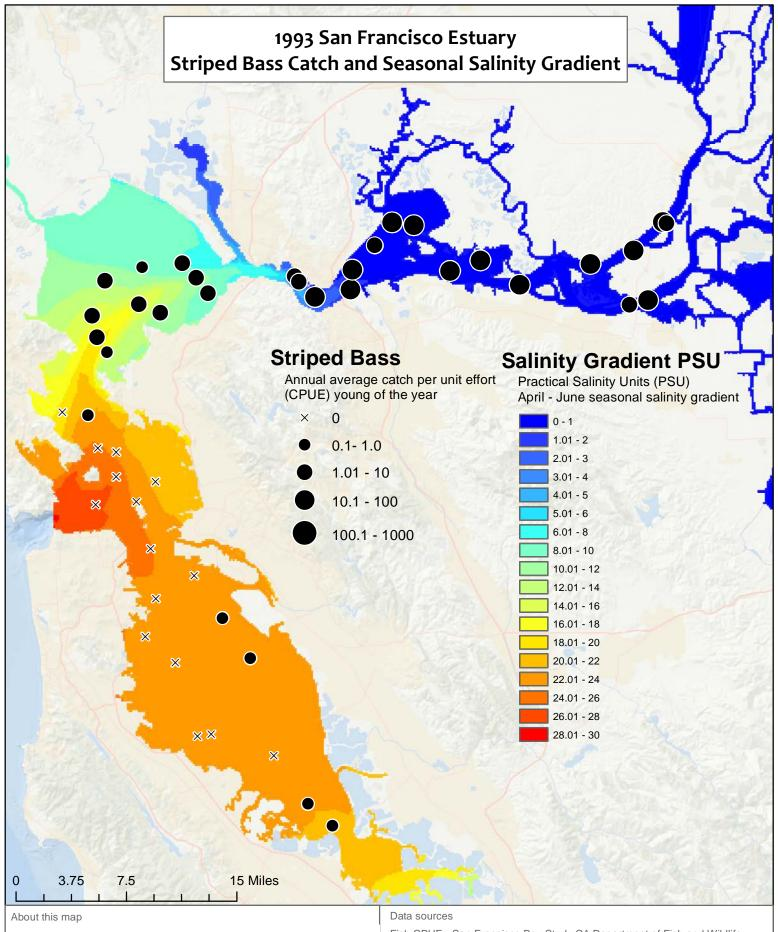
Basemap - ESRI, DeLorme, BEBCO, NAANGDC, & others



Fish CPUE - San Francisco Bay Study CA Department of Fish and Wildlife and the Interagency Ecological Program

Salinity Gradient - Coarse-grid version of UnTRIM San Francisco Bay-Delta Model, Delta Modeling Associates

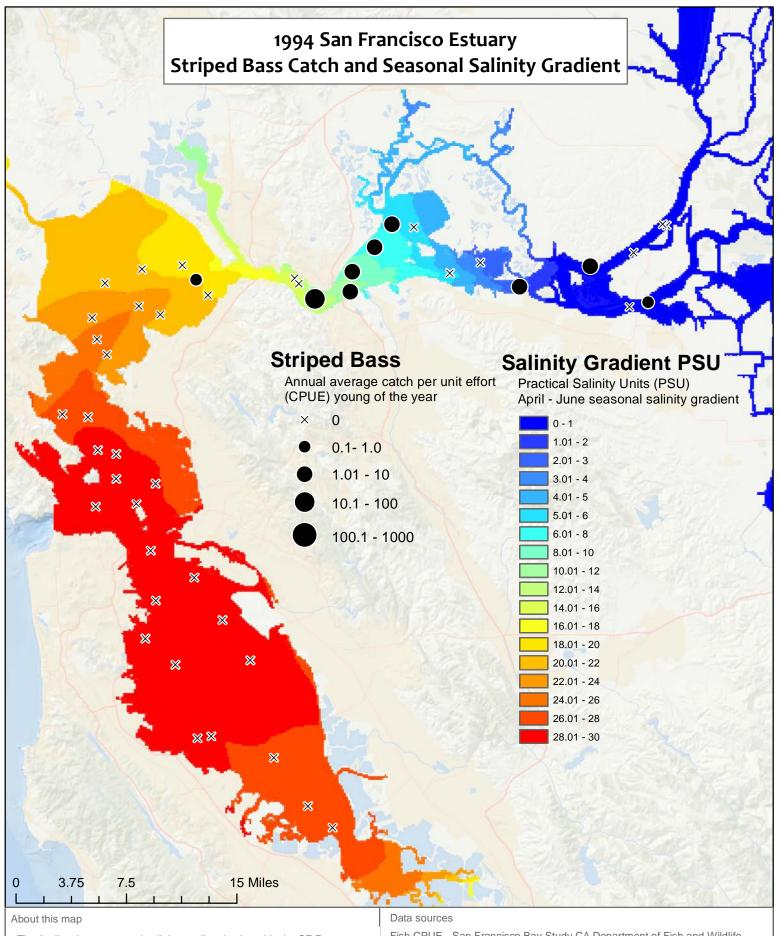
Basemap - ESRI, DeLorme, BEBCO, NAANGDC, & others



Fish CPUE - San Francisco Bay Study CA Department of Fish and Wildlife and the Interagency Ecological Program

Salinity Gradient - Coarse-grid version of UnTRIM San Francisco Bay-Delta Model, Delta Modeling Associates

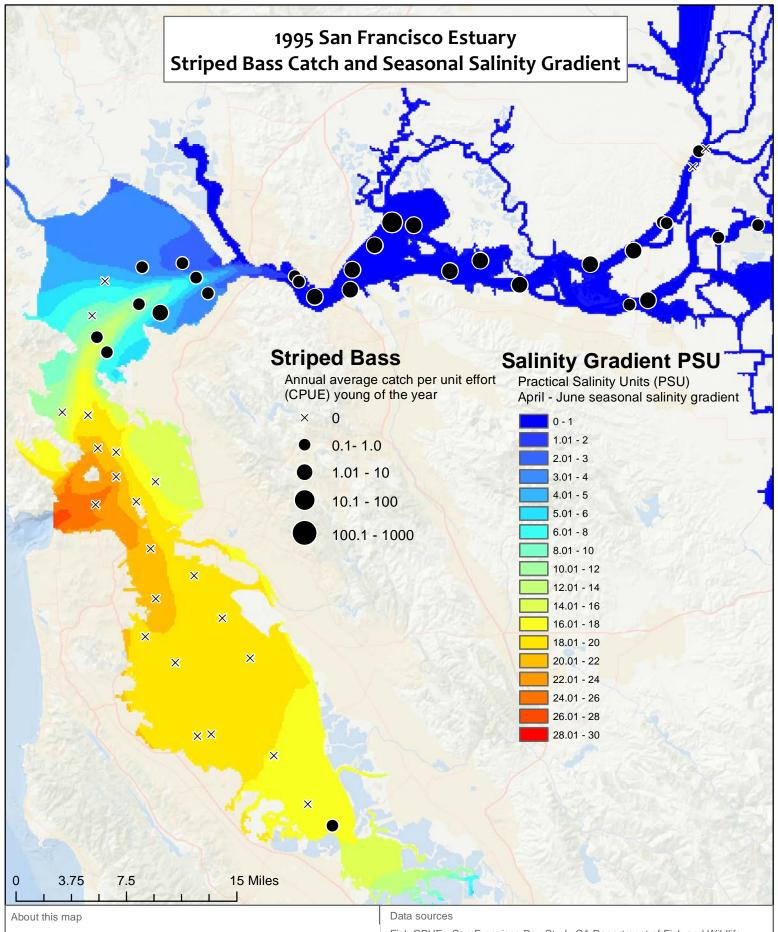
Basemap - ESRI, DeLorme, BEBCO, NAANGDC, & others



Fish CPUE - San Francisco Bay Study CA Department of Fish and Wildlife and the Interagency Ecological Program

Salinity Gradient - Coarse-grid version of UnTRIM San Francisco Bay-Delta Model, Delta Modeling Associates

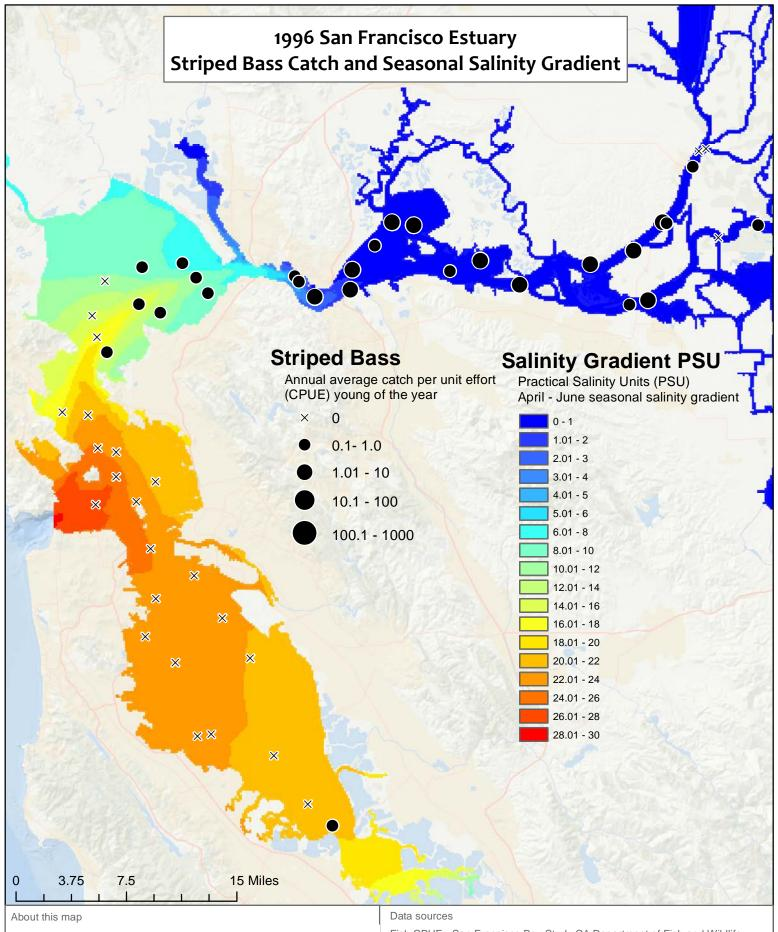
Basemap - ESRI, DeLorme, BEBCO, NAANGDC, & others



Fish CPUE - San Francisco Bay Study CA Department of Fish and Wildlife and the Interagency Ecological Program

Salinity Gradient - Coarse-grid version of UnTRIM San Francisco Bay-Delta Model, Delta Modeling Associates

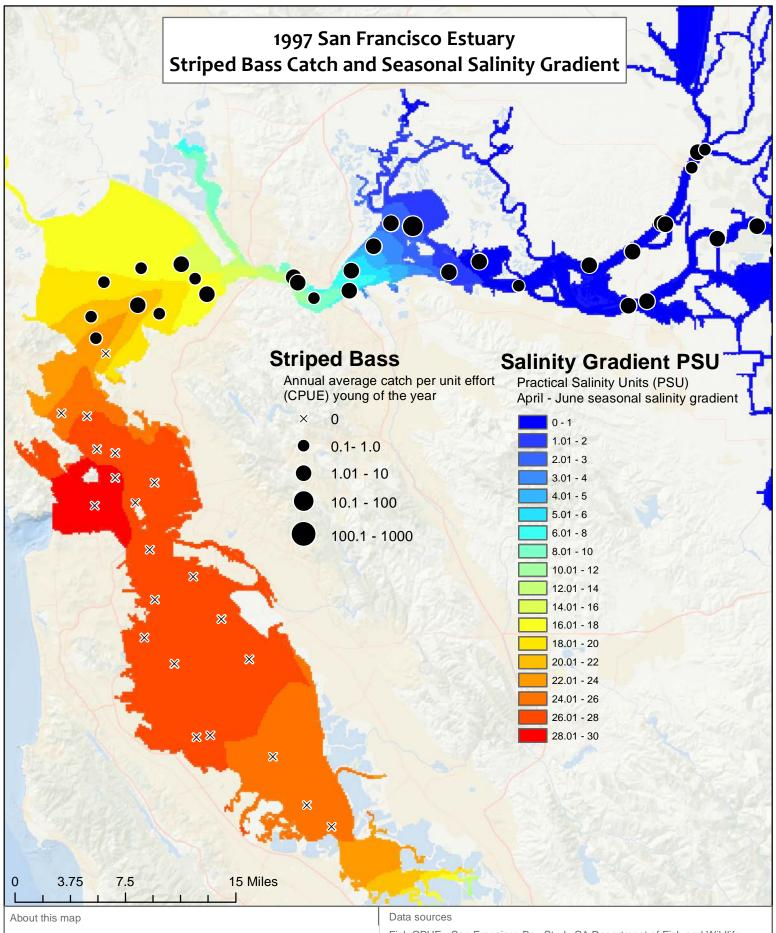
Basemap - ESRI, DeLorme, BEBCO, NAANGDC, & others



Fish CPUE - San Francisco Bay Study CA Department of Fish and Wildlife and the Interagency Ecological Program

Salinity Gradient - Coarse-grid version of UnTRIM San Francisco Bay-Delta Model, Delta Modeling Associates

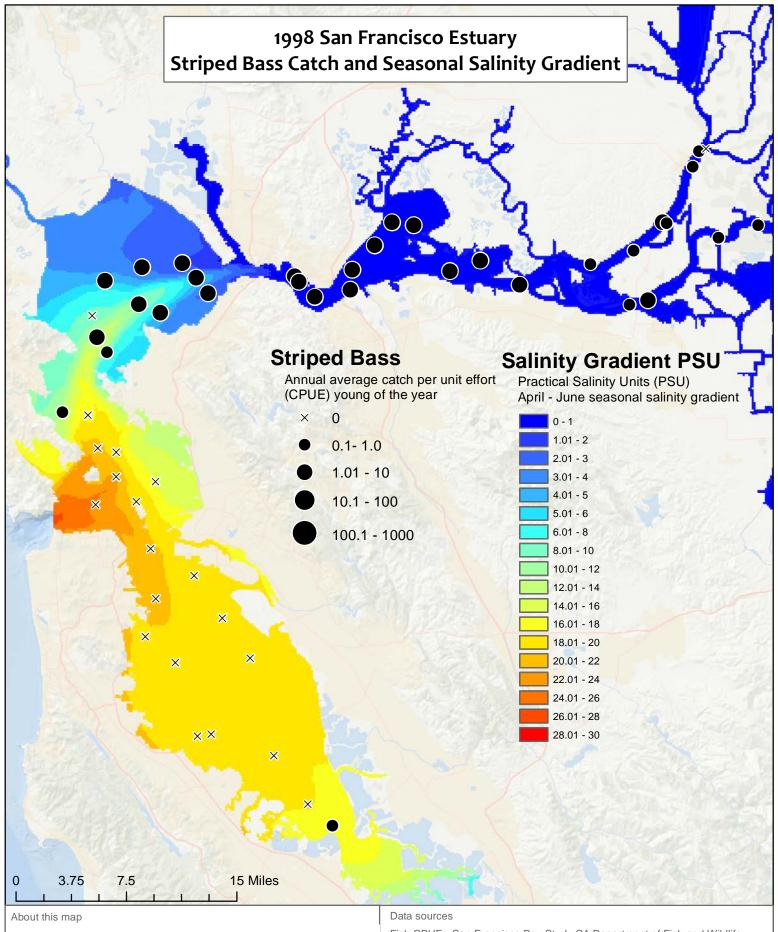
Basemap - ESRI, DeLorme, BEBCO, NAANGDC, & others



Fish CPUE - San Francisco Bay Study CA Department of Fish and Wildlife and the Interagency Ecological Program

Salinity Gradient - Coarse-grid version of UnTRIM San Francisco Bay-Delta Model, Delta Modeling Associates

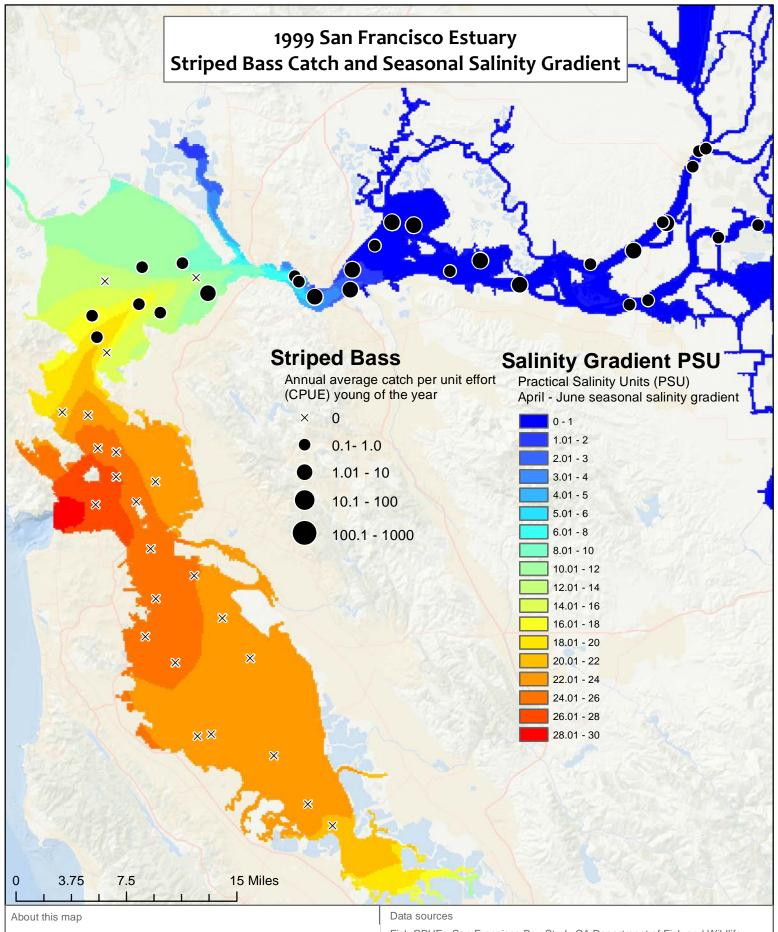
Basemap - ESRI, DeLorme, BEBCO, NAANGDC, & others



Fish CPUE - San Francisco Bay Study CA Department of Fish and Wildlife and the Interagency Ecological Program

Salinity Gradient - Coarse-grid version of UnTRIM San Francisco Bay-Delta Model, Delta Modeling Associates

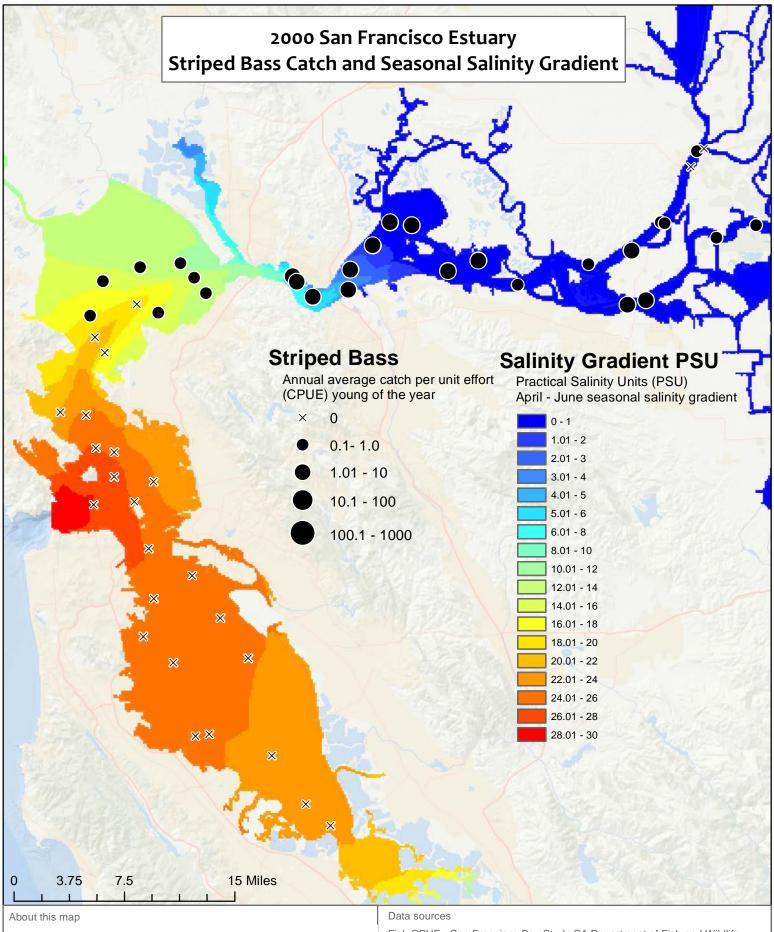
Basemap - ESRI, DeLorme, BEBCO, NAANGDC, & others



Fish CPUE - San Francisco Bay Study CA Department of Fish and Wildlife and the Interagency Ecological Program

Salinity Gradient - Coarse-grid version of UnTRIM San Francisco Bay-Delta Model, Delta Modeling Associates

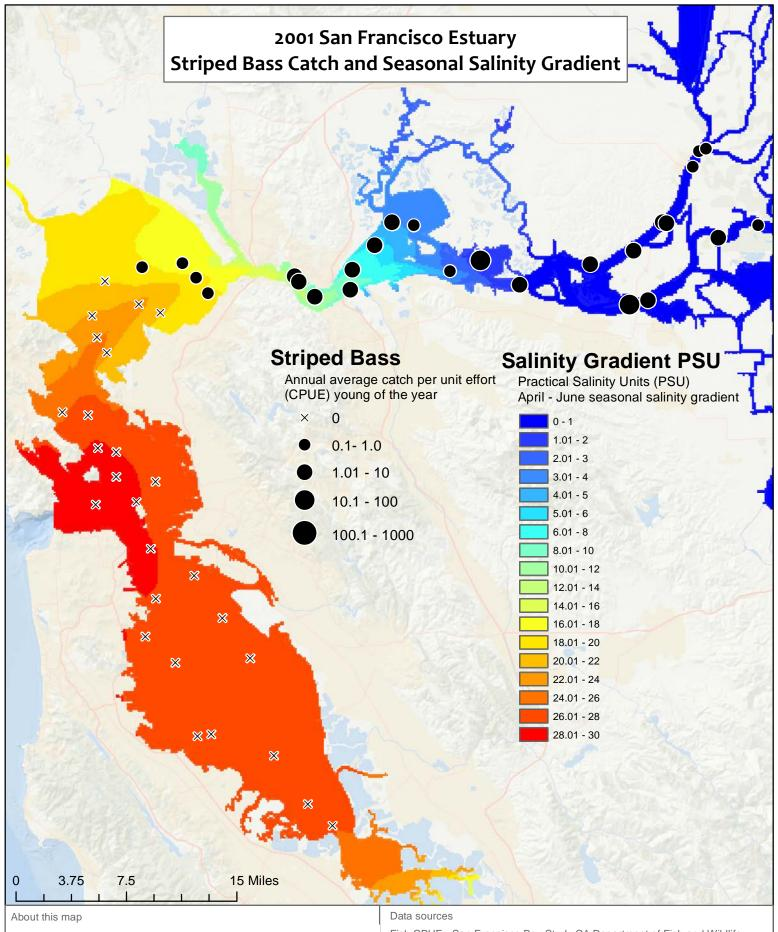
Basemap - ESRI, DeLorme, BEBCO, NAANGDC, & others



Fish CPUE - San Francisco Bay Study CA Department of Fish and Wildlife and the Interagency Ecological Program

Salinity Gradient - Coarse-grid version of UnTRIM San Francisco Bay-Delta Model, Delta Modeling Associates

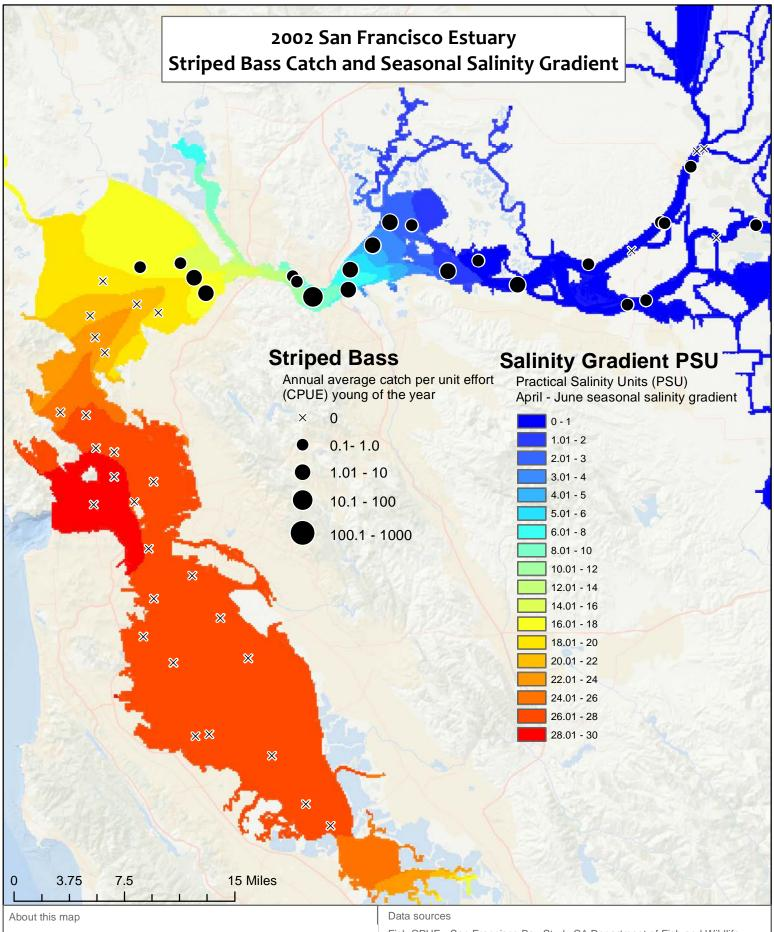
Basemap - ESRI, DeLorme, BEBCO, NAANGDC, & others



Fish CPUE - San Francisco Bay Study CA Department of Fish and Wildlife and the Interagency Ecological Program

Salinity Gradient - Coarse-grid version of UnTRIM San Francisco Bay-Delta Model, Delta Modeling Associates

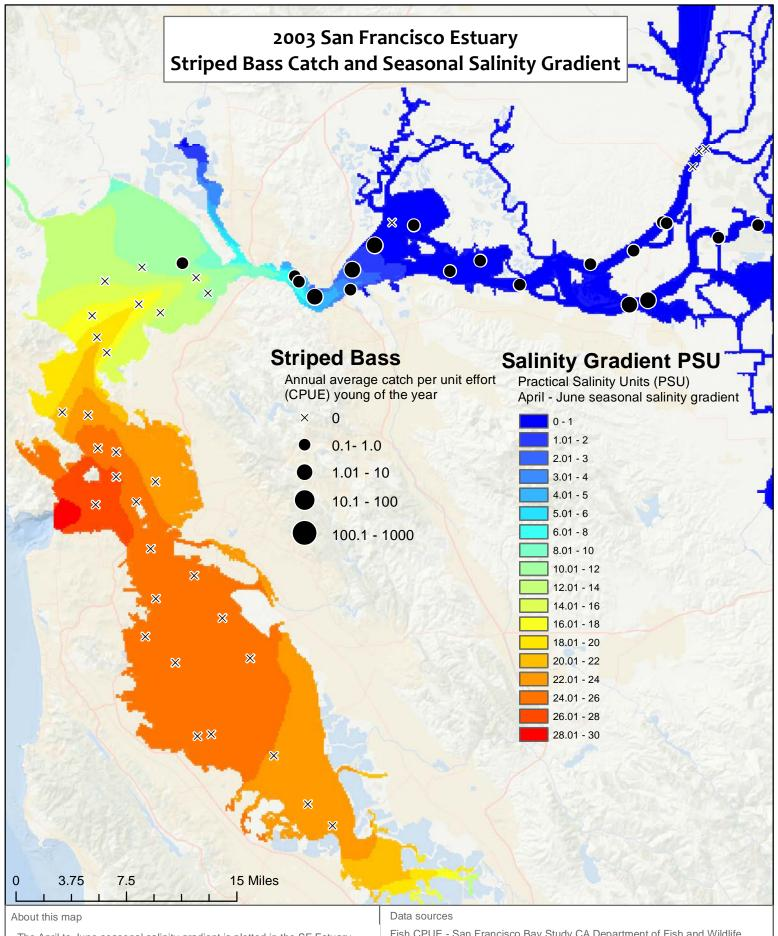
Basemap - ESRI, DeLorme, BEBCO, NAANGDC, & others



Fish CPUE - San Francisco Bay Study CA Department of Fish and Wildlife and the Interagency Ecological Program

Salinity Gradient - Coarse-grid version of UnTRIM San Francisco Bay-Delta Model, Delta Modeling Associates

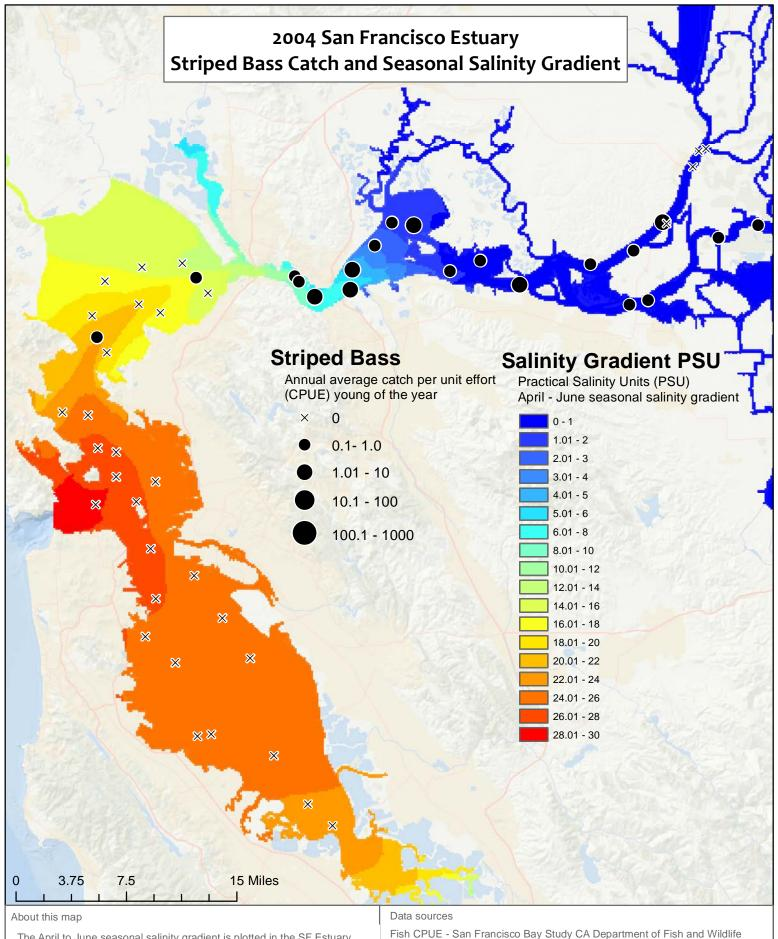
Basemap - ESRI, DeLorme, BEBCO, NAANGDC, & others



Fish CPUE - San Francisco Bay Study CA Department of Fish and Wildlife and the Interagency Ecological Program

Salinity Gradient - Coarse-grid version of UnTRIM San Francisco Bay-Delta Model, Delta Modeling Associates

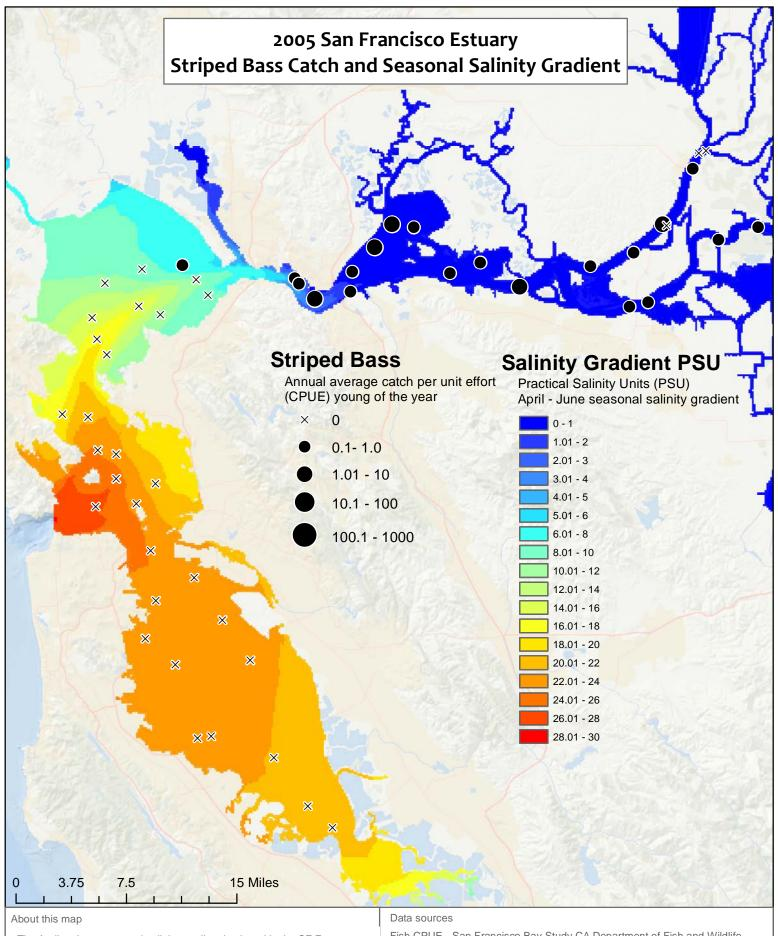
Basemap - ESRI, DeLorme, BEBCO, NAANGDC, & others



and the Interagency Ecological Program

Salinity Gradient - Coarse-grid version of UnTRIM San Francisco Bay-Delta Model, Delta Modeling Associates

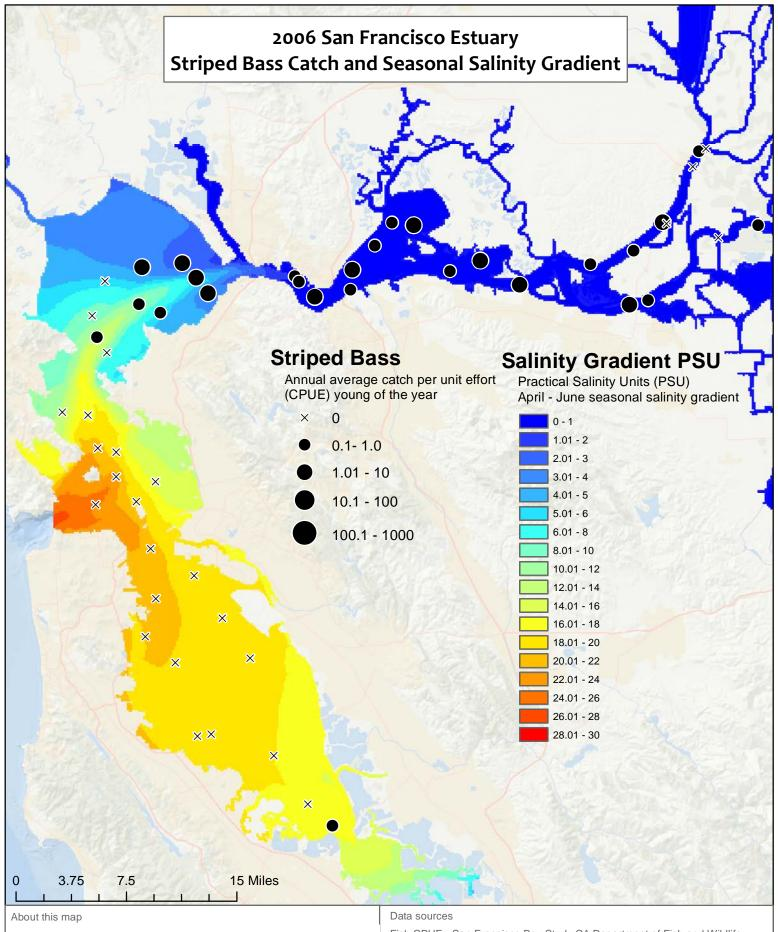
Basemap - ESRI, DeLorme, BEBCO, NAANGDC, & others



Fish CPUE - San Francisco Bay Study CA Department of Fish and Wildlife and the Interagency Ecological Program

Salinity Gradient - Coarse-grid version of UnTRIM San Francisco Bay-Delta Model, Delta Modeling Associates

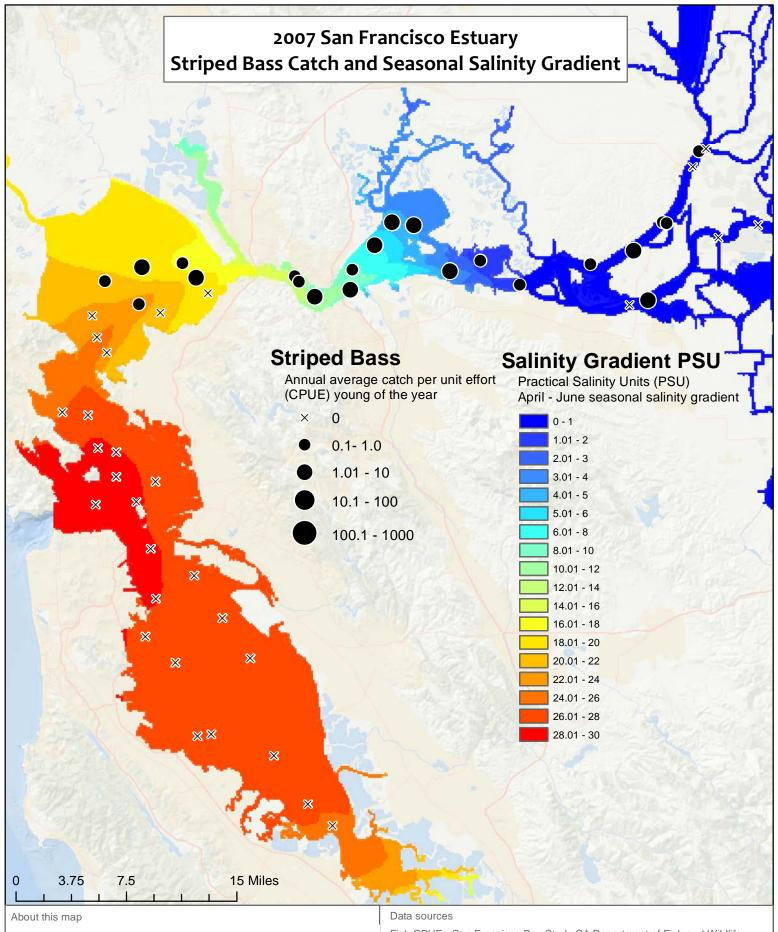
Basemap - ESRI, DeLorme, BEBCO, NAANGDC, & others



Fish CPUE - San Francisco Bay Study CA Department of Fish and Wildlife and the Interagency Ecological Program

Salinity Gradient - Coarse-grid version of UnTRIM San Francisco Bay-Delta Model, Delta Modeling Associates

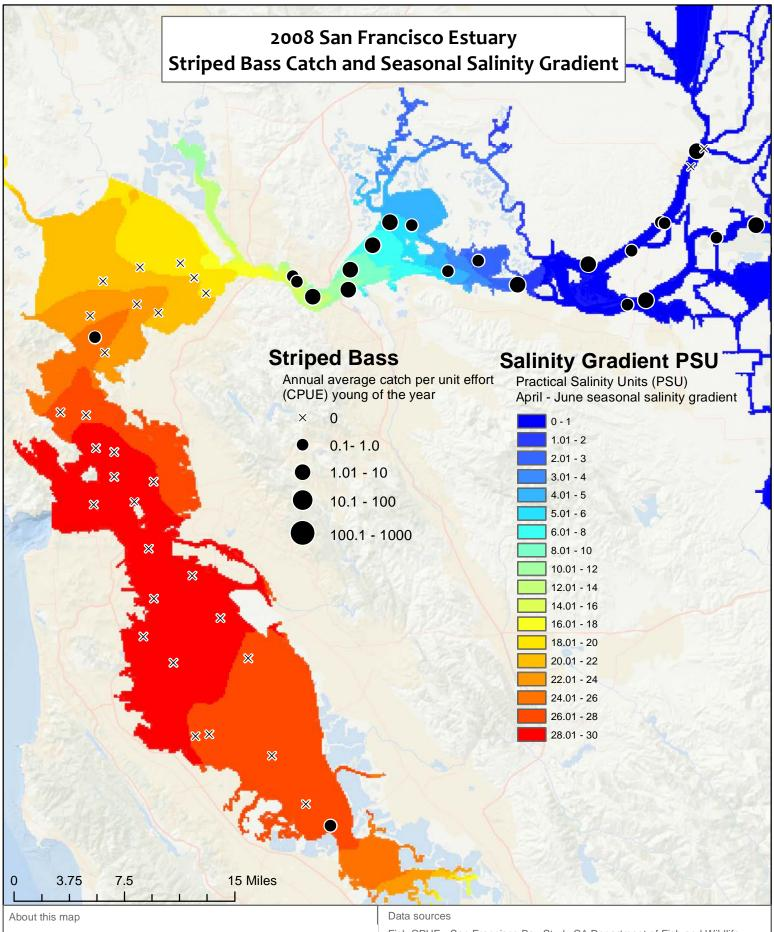
Basemap - ESRI, DeLorme, BEBCO, NAANGDC, & others



Fish CPUE - San Francisco Bay Study CA Department of Fish and Wildlife and the Interagency Ecological Program

Salinity Gradient - Coarse-grid version of UnTRIM San Francisco Bay-Delta Model, Delta Modeling Associates

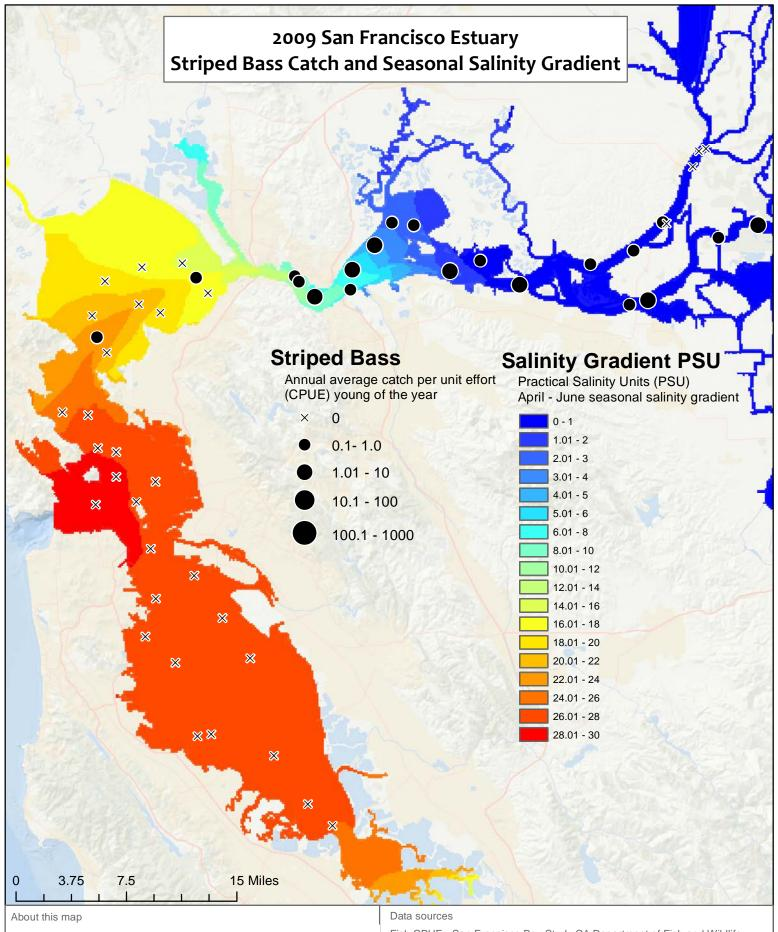
Basemap - ESRI, DeLorme, BEBCO, NAANGDC, & others



Fish CPUE - San Francisco Bay Study CA Department of Fish and Wildlife and the Interagency Ecological Program

Salinity Gradient - Coarse-grid version of UnTRIM San Francisco Bay-Delta Model, Delta Modeling Associates

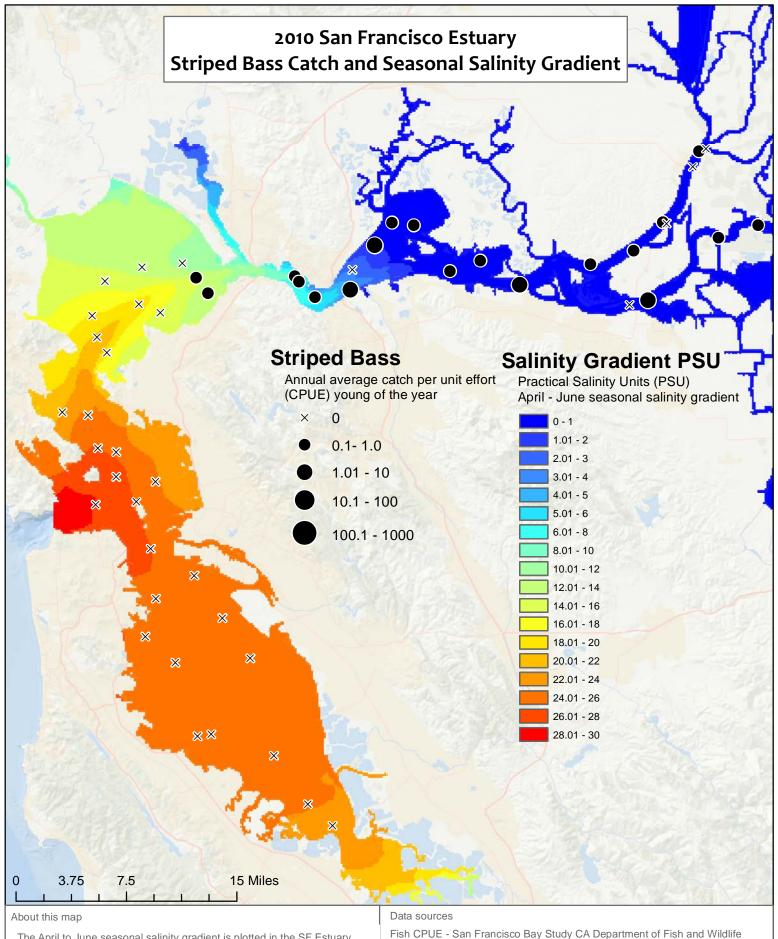
Basemap - ESRI, DeLorme, BEBCO, NAANGDC, & others



Fish CPUE - San Francisco Bay Study CA Department of Fish and Wildlife and the Interagency Ecological Program

Salinity Gradient - Coarse-grid version of UnTRIM San Francisco Bay-Delta Model, Delta Modeling Associates

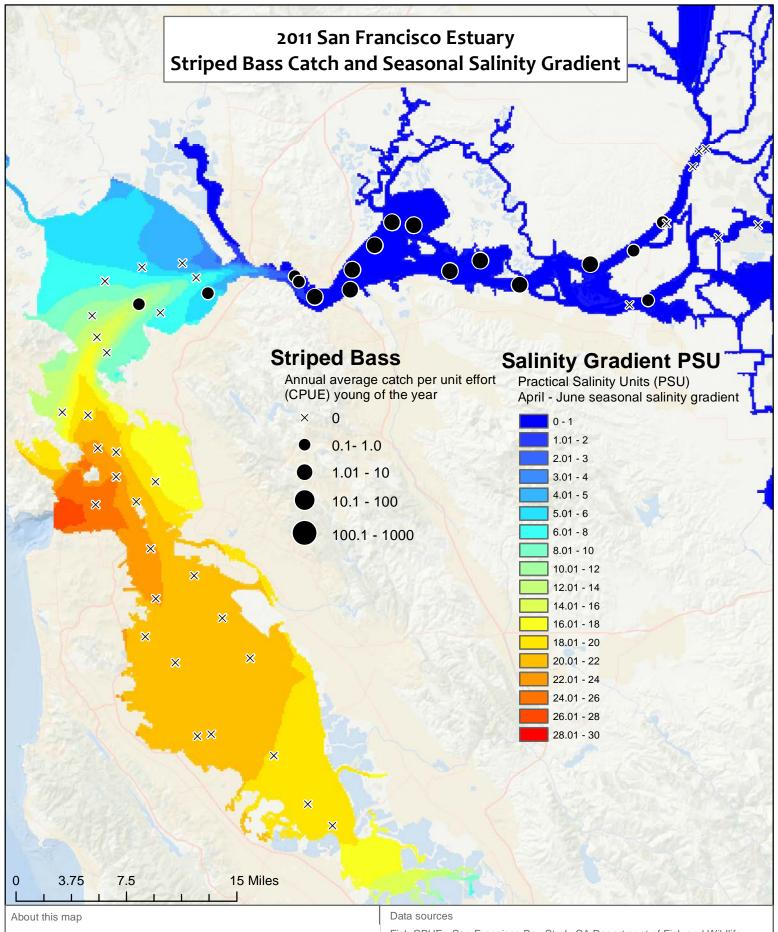
Basemap - ESRI, DeLorme, BEBCO, NAANGDC, & others



and the Interagency Ecological Program

Salinity Gradient - Coarse-grid version of UnTRIM San Francisco Bay-Delta Model, Delta Modeling Associates

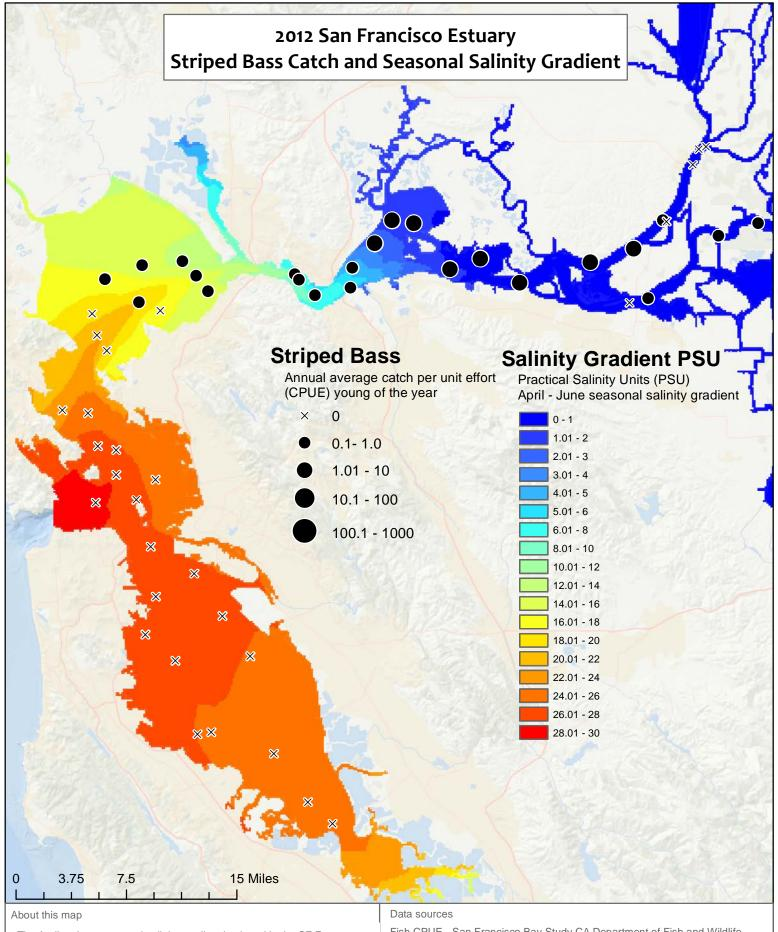
Basemap - ESRI, DeLorme, BEBCO, NAANGDC, & others



Fish CPUE - San Francisco Bay Study CA Department of Fish and Wildlife and the Interagency Ecological Program

Salinity Gradient - Coarse-grid version of UnTRIM San Francisco Bay-Delta Model, Delta Modeling Associates

Basemap - ESRI, DeLorme, BEBCO, NAANGDC, & others



Fish CPUE - San Francisco Bay Study CA Department of Fish and Wildlife and the Interagency Ecological Program

Salinity Gradient - Coarse-grid version of UnTRIM San Francisco Bay-Delta Model, Delta Modeling Associates

Basemap - ESRI, DeLorme, BEBCO, NAANGDC, & others