



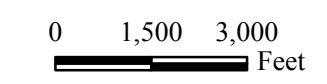


LEGEND

-  MAJOR ROADS
-  SURFACE WATER
-  URBAN AREAS
-  EXTENT OF AREA OF CONCERN
(THE CENTER FOR THE GREAT LAKES AREAS OF CONCERN
FACT SHEET, SHEYBOYGAN RIVER, WISCONSIN, MAY 9, 1990)

NOTE: AREA OF CONCERN BOUNDARY AS APPROVED BY THE WISCONSIN DEPARTMENT OF NATURAL RESOURCES ON OCTOBER 8, 2004.

SOURCE: MODIFIED FROM THE CENTER FOR THE GREAT LAKES, 1990, AND ESRI, 2005.



**SHEBOYGAN RIVER, WISCONSIN
AREA OF CONCERN**

Great
Lakes
National
Program
Office

