Emissions, What Emissions

2015 International Emission Inventory Conference



Confederated Tribes of the Colville Reservation Air Quality Program

Confederated Tribes of the Colville Reservation

1.4 Million Acres 12 Tribes 7,587 residents 3.5 people per square mile Major employers -Tribal, County, State and Federal governments Lands in both fee (20%) trust (80%)



Very Divers Environment

2,755 miles of streams **430 lakes** 7,672 acres of surface water 28,500 acres of wetland 902,622 acres forests 455,276 acres of rangelands 25,500 acres of agriculture land. 7000 miles of roads



All Covered by an Air Quality Program of One



Stages of an Emission Inventory

- Emission Inventory Preparation Plan (QAPP)
- Gather Data
- Enter Data into Tribal Emission Inventory Software Solution (TEISS)
- Submit Date to Emission Inventory System
- > Write a Report
- > Utilize Data for Air Quality Program
- Talk about what a good job was done

Uses of El Data

- Monitor site selection
- Land use planning
- Permitting
- Inspections
- Future needs of the program
- Funding
- Proximity to Sensitive Groups

Emission Sources

- 2 Title V plywood and sawmill
- 11 Gasoline stations convenience stores
- Asphalt batch plant, permanent and portable
- Concrete batch plant
- Residential wood stoves
- Prescribed fire, forest practices
- > Wildfire
- Agricultural fires

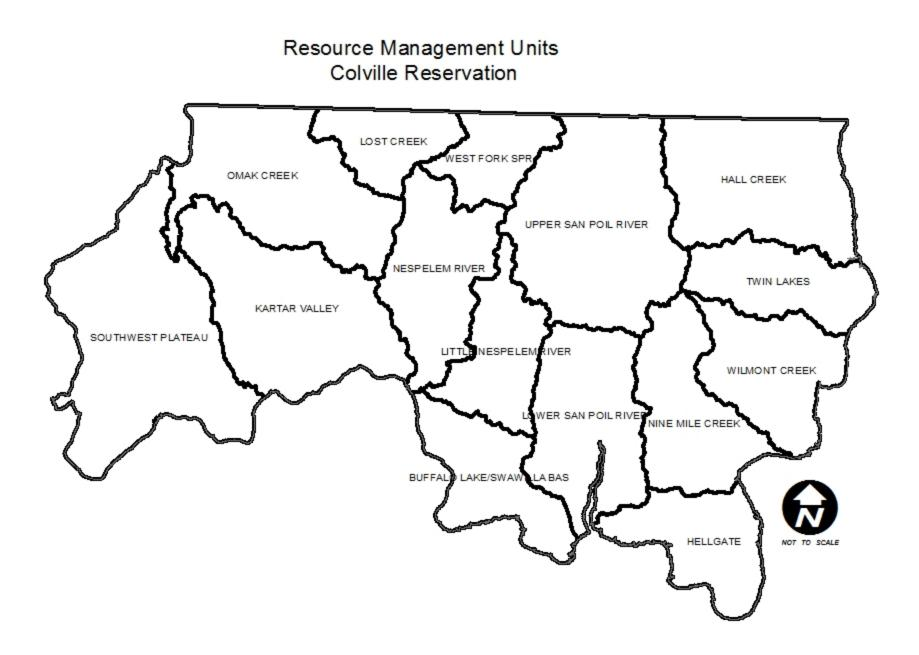


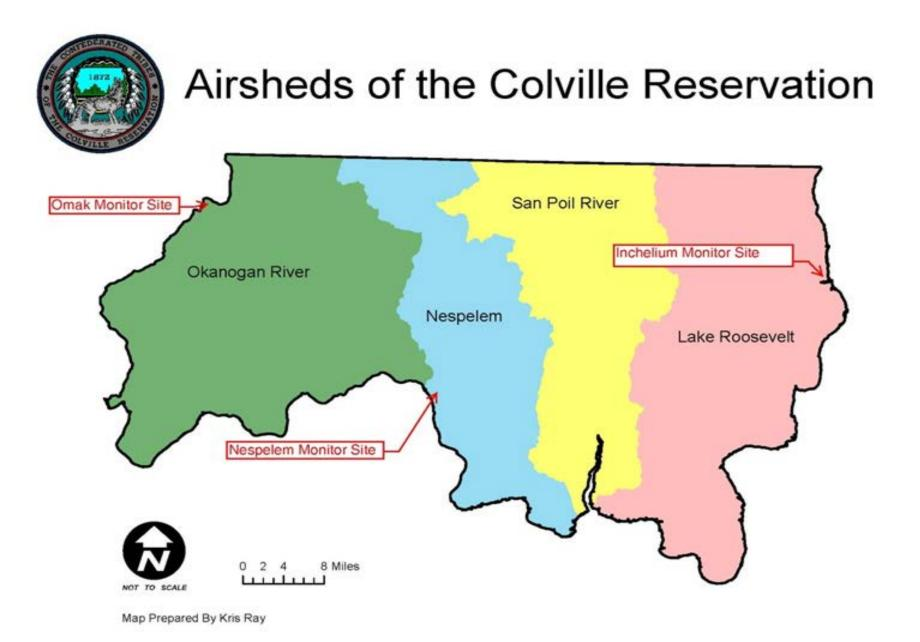
Airshed Development

Frame work for data

Set priority areas

Identify differences across the Reservation





Emission Sources

Okanogan River

- 2 Title V Facilities
- 1 Asphalt Batch Plant
- 6 Gas Stations

Nespelem River

- 2 Gas Stations
- 1 Concrete Batch Plant

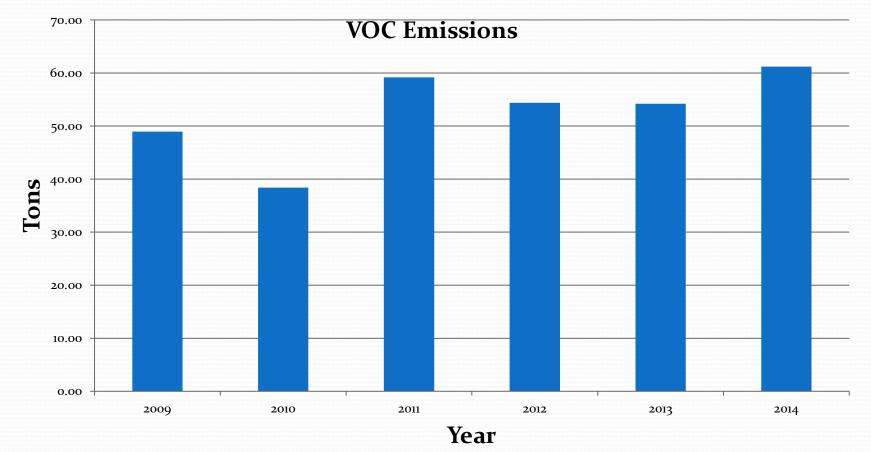
San Poil River

I Gas Station

Lake Roosevelt

I Gas Station

VOC Trends



VOC by Airshed 2014

Okanogan River – 39 tons

Nespelem River – 11 tons

San Poil River – 1.7 tons

Lake Roosevelt – 1.5 tons

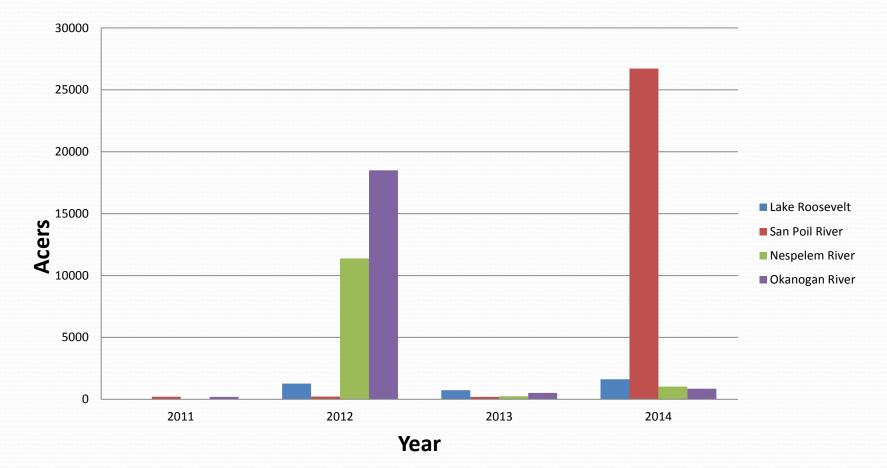


Fire Smoke



- Residential Wood Stove
- Prescribed Fires
- Agricultural Fires
- Wildfires
- Industry
- Individual Debris Burning
- Discrete Events

Wildfire by Airshed and Year

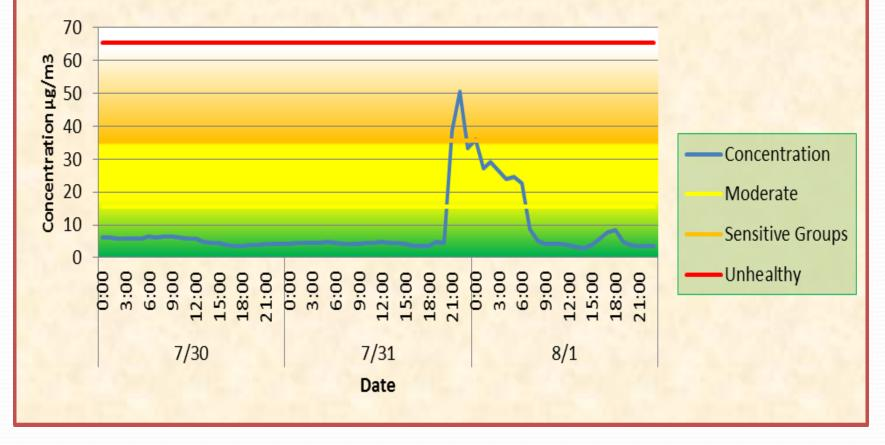


Disautel Fire July 2012



Omak Air Monitor Concentration, Disautel Landfill Fire

July 30 to August 1, 2012



Emission by Season

Month												
Туре	October	November	December	January	Febuary	March	April	May	June	July	August	Septmeber
Residential wood Stoves												
Residential Wood Debris												
Agricultural Fire												
Prescirbed Fire												
Wildfire												
Title V Souces					-							
Asphalt Plant												

Closing Thoughts

- Not Sophisticated
- Submitting Data to NEI a Bonus
- Leverage Information
- Provide Information to Public
- End Goal is to Protect Human Health and the Environment









Kris Ray Air Quality Program Confederated Tribes of the Colville Reservation

kris.ray@colvilletribes.com

509-634-2418



