EPA Nonpoint Oil and Gas Emission Estimation Tool

Regi Oommen and Mike Pring, Eastern Research Group, Inc. Jennifer Snyder, U.S. EPA

April 16, 2015

2015 Emission Inventory Conference San Diego, CA



EPA Nonpoint Oil and Gas Emission Estimation Tool

- Access-based emissions estimation calculator
 - County-level activity data
 - County-level process characterization data
 - Emission factors
 - Generates county-level emission estimates by SCC
 - EIS export to National Emission Inventory (NEI)
- State application
 - Portable
 - User-defined inputs
- EPA application
 - Gapfill NEI where no state data available

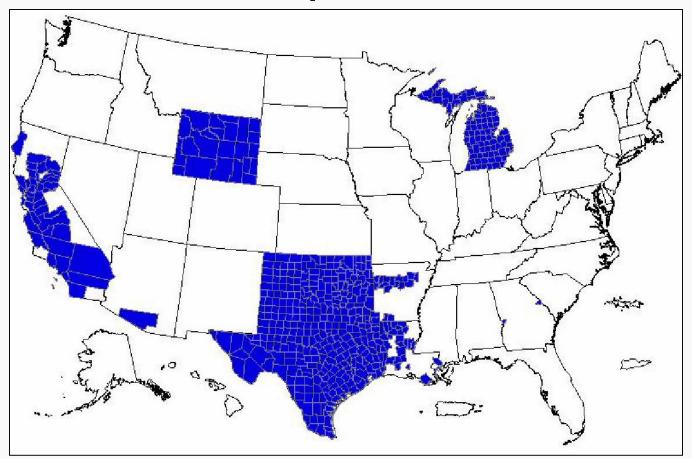


National Emission Inventory

- Goals
 - Complete
 - Best available information
 - Transparent
- Triennial national emissions inventory
 - Point sources (~100,000 facilities)
 - Nonpoint and mobile sources (county-process specific)
- State, local, and tribal data
 - CAA-based thresholds for point sources, states can go lower
- States can voluntarily submit HAP and GHG data
 - EPA augments to complete HAP inventory
 - Stationary source GHGs are not part of the official NEI



2008 NEI Nonpoint Oil and Gas





Nonpoint Estimate Needed

- ERTAC recognized need for development of national criteria and HAP emission estimates
 - First established for 2008 NEI
 - Purpose: Develop NEI methodologies for estimates
- Established National Oil and Gas Committee (2011)
 - OAQPS/EIAG, Westar/WRAP, MARAMA, CenSARA, LADCO, states
 - Prepared white paper regarding need for national estimates
 - EPA funding/resources became available to develop Tool in early 2012
- EPA Inspector General Report (February, 2013)
 - "EPA Needs to Improve Air Emissions Data for the Oil and Natural Gas Production Sector"
 - Concluded that "...the NEI likely underestimates oil and gas emissions"



Regulatory and Inventory Activity

- NSPS 0000 Revisions
 - Standards of Performance for Crude Oil and Natural Gas Production,
 Transmission and Distribution
 - Issued in 2012; updated in 2013 and 2014
- GHGRP Subpart W
 - Petroleum and Natural Gas Systems
 - Initial reporting for 2011
- WRAP oil and gas inventories
- CenSARA oil and gas inventories
- State oil and gas inventories (Texas, Wyoming, Pennsylvania)



Tool Project Objectives

- Tool development effort funded in early 2012
- Develop a nonpoint methodology to estimate CAPs and HAP emissions for 2011
- Implement methodology to develop county-level emission estimates
- Develop a tool using Microsoft® Access
- Make available to States and local agencies to develop emission inventories based on user supplied activity and emissions inputs



Tool Development

- Based on estimation methodologies developed by CenSARA
 - TX, OK, KS, NE, LA, AR, IA, MO
 - Basin level spatial resolution
 - Technical approaches were sound and based on new data
 - Data from operator surveys, permit reviews, literature reviews, the Climate Registry, and previous studies
- Expanded coverage to all states
 - Initially populated with process data averaged from the CenSARA basins
- National activity data compiled
 - DrillingInfo
 - State databases and websites



Covered Processes

- Artificial Lift Engines
- Associated Gas Venting
- Condensate Tanks
- Crude Oil Tanks
- Dehydrators
- Drilling Rigs
- Fugitive Emissions
- Gas-Actuated Pneumatic Pumps
- Heaters

- Hydraulic Fracturing Pumps
- Lateral Compressor Engines
- Liquids Unloading
- Hydrocarbon Liquids Loading
- Mud Degassing
- Pneumatic Devices
- Produced Water Tanks
- Well Completion Venting
- Wellhead Compressor Engines



Tool Structure

- Access-based
 - Portable
 - States can use tool independently, or provide data to EPA for inclusion
 - Handles large data sets
 - Combination of tables, queries, and macros
- Generates county-level estimates
 - SCC-specific (currently includes 51 SCCs)
 - Pollutant-specific
 - Annual estimates
- User-specified geographic coverage
- User-specified source category coverage



Tool Functionality Updates

- National Oil and Gas Committee review
- State user review
- Improved spatial resolution of process data to county level
- Separated coalbed methane wells
- Point source subtraction utility
- EIS data export function
- Addition of reference fields

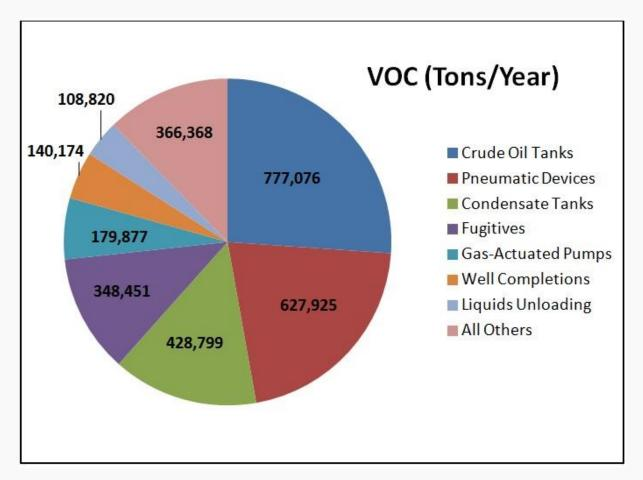


Tool Process/Activity Updates

- WRAP inventory efforts
 - Specific basins in CO, ND, NM, MT, UT, WY
- State input and review
 - KS, MI, ND, NM, NV, NY, OH, TX, UT, WV
- EPA inventory efforts
 - GHGRP Subpart W
 - National GHG EI
- EPA regulatory efforts
 - NSPS OOOO updates

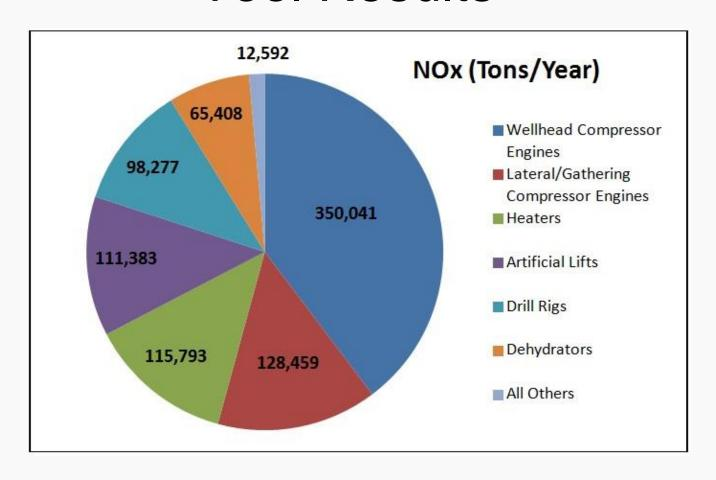


Tool Results



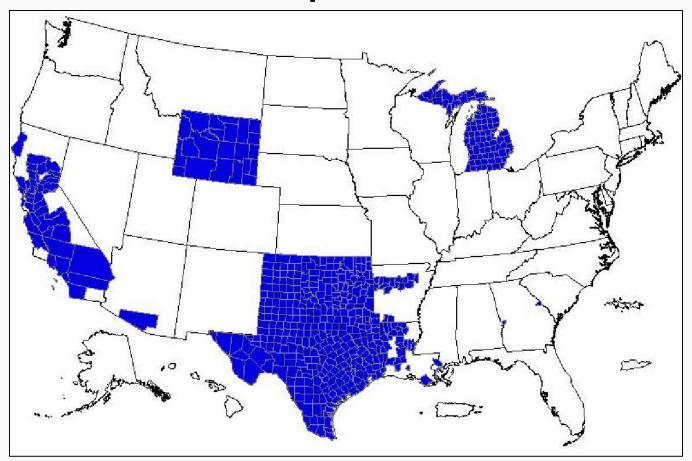


Tool Results



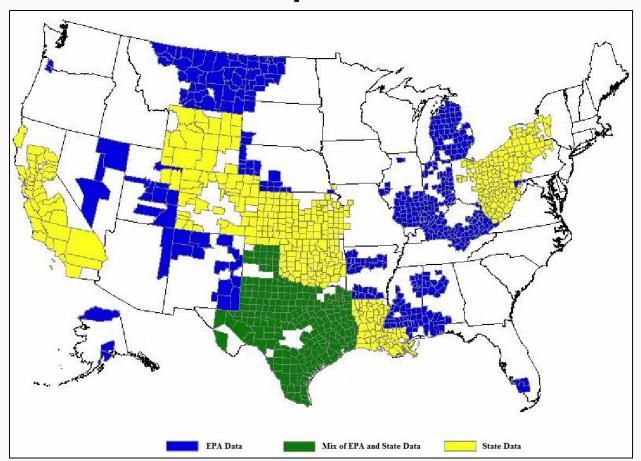


2008 NEI Nonpoint Oil and Gas





2011 NEI Nonpoint Oil and Gas





Next Steps

- Structural/Architectural updates
 - Enhanced user interface
 - Consolidation of gas composition profiles into a master table
 - Separation of exploration and production modules
- Incorporation of new data
 - GHGRP Subpart W
 - State data being compiled for 2014 NEI
- Addition of new categories
- Conventional and unconventional activity data
 - Currently only exploration
- Release of Version 1 of the 2014 NEI in Fall 2015



Questions?