Appalachian Stream Mitigation Workshop: Off-Site Mitigation Options – Kentucky In-Lieu Fee Program


Patricia A. Grace-Jarrett, Ph. D.

Senior Project Manager

Louisville District

April 15, 2011





- History, Overview
- Compensation for Impacts in the Appalachian Region
- Existing Challenges
- Compliance with the Mitigation Rule
 - New Elements
 - Transition Issues

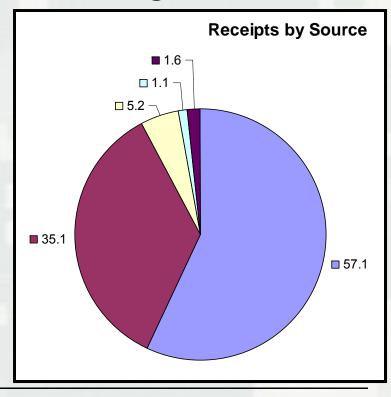


History, Overview

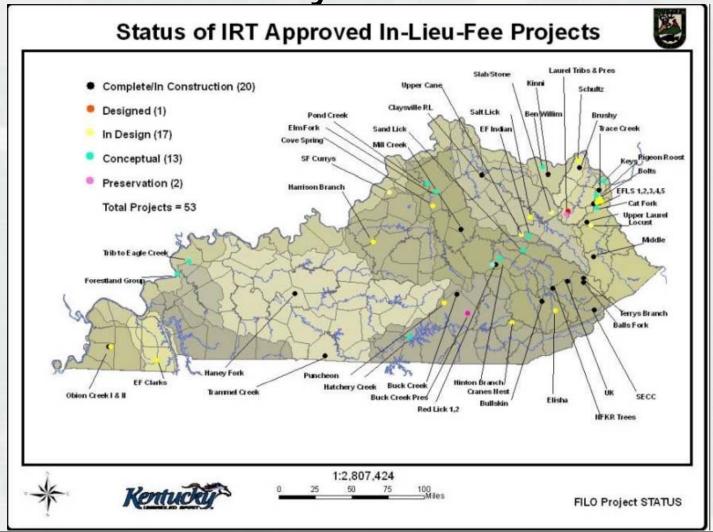


Off-Site Mitigation Options – KY ILF Program: History/Overview

- \$77 M 2002 present
- 440,000 linear feet of stream mitigation
- 55 projects statewide
- Payments (overall):
 - ▶~ 60% for KYTC
 - ▶ ~ 30% for mining industry



History/Overview





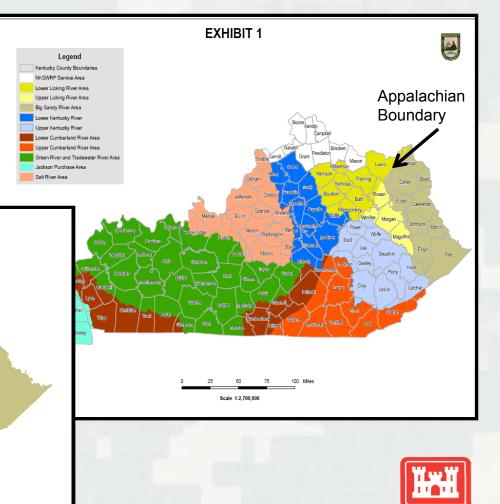
Compensation for Impacts in the Appalachian Region



Off-Site Mitigation Options – KY ILF Program: Compensation in Appalachia

60% projects in Appalachian Region

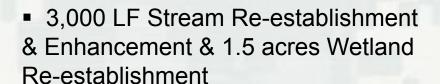
1:1.403.372



BUILDING STRONG®

Terry's Branch Kentucky River






- 5.0 Acres Riparian Forest
- Heterogeneous in-stream habitat





Laurel Gorge

Big Sandy River





Mill Creek Kentucky River



- 700 LF Stream Re-establishment, Wetland Re-establishment
- Aquifer reconstruction
- Denitrification System
- Educational Outreach





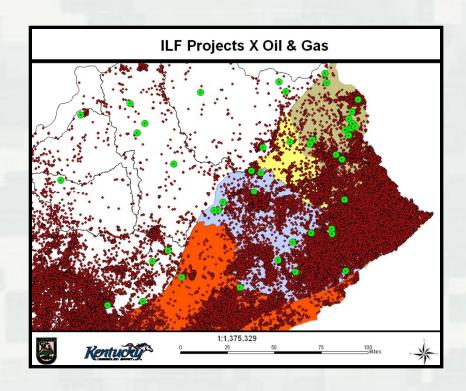
Existing Challenges

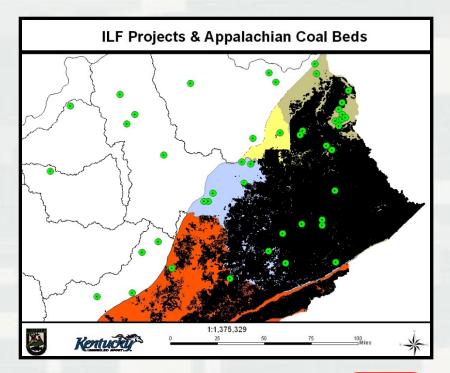


Off-Site Mitigation Options – KY ILF Program: Challenges

Site Selection







Multiple Property Owners



Compliance with the Mitigation Rule

- New Elements
- Transition Issues




Compliance with the Mitigation Rule

New Elements



Off-Site Mitigation Options – KY ILF Program: Compliance w/2008 Rule – New Elements

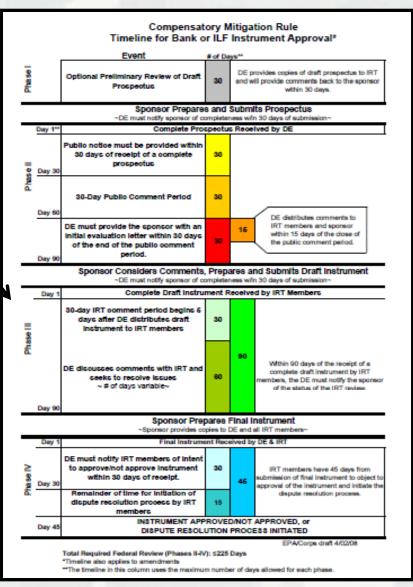
- Preference Hierarchy
- MRT = IRT
- ILF Programs "bank like"
- ILF Instruments (Umbrella)
 - ▶ Defines processes, roles, responsibilities
 - Compensation Planning Framework (CPF) – prioritization criteria, service areas
- Mitigation Plans credit release schedule + performance measures
- Project Approval Instrument Mods



Off-Site Mitigation Options – KY ILF Program: Compliance w/2008 Rule – New Elements

KDFWR ILF Instrument

- Umbrella
- Draft Instrument/Phase III (~ 90 days)
- PN issued November 2010 (LRL-2010-325)
- Final Instrument Preparation

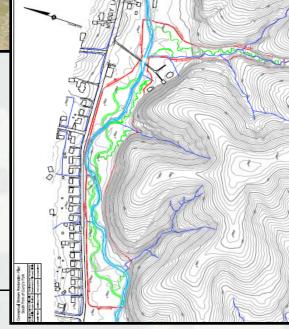


Compliance w/2008 Rule - New Elements

Mitigation Plans

- 12+ Elements:
 - ▶ Objectives
 - ► Site selection
 - ▶ Baseline info.
 - ► Credit determination
 - ▶ Work plan
 - ▶ Maintenance plan
 - ▶ Performance standards
 - ▶ Monitoring requirements
 - ► Long-term mgt plan
 - ▶ Adaptive mgt
 - ► Financial assurances
 - ➤ Other (credit release schedule)





Example Stream Success Criteria

T 10 .	0.75	Initial Design	V	ν	V A	v	Final Value
Type/Category	Criteria	Value	Year 1	Year 2	Year 3	Year 4	(after 5 years)
Geomorphological	Bank Erosion Hazard Index (BEHI)	Baseline Survey Values	Moderate (<30)	Moderate (<30)	Moderate (<30)	Moderate (<25)	Low (<20
	Vertical Stability - Bank Height Ratio (BHR)	"As-Built" Report	0.9-1.1	0.9-1.1	0.9-1.1	0.9-1.1	0.9-1
	Vertical Stability -Entrenchment Ratio (ER)	"As-Built" Report	< 1.4 (+/- 0.2)	< 1.4 (+/- 0.2)	< 1.4 (+/- 0.2)	< 1.4 (+/- 0.2)	< 1.4 (+ <i>l</i> - 0.2
	Lateral Stability - Meander Width Ratio (MWR)	"As-Built" Report	< 5% change from constructed value	< 5% change from constructed value	< 5% change from constructed value	< 5% change from constructed value	< 5% change from constructed value
	Project Width/Depth ratio:Reference Width/Depth Ratio	"As-Built" Report & Reference Reach	1.0-1.2				1.0-1.
	Stable Banks and Channel (assessed visually and documented photographically)	"As-Built" Report	No bank sloughing, head cuts, significant deposition, or significant instability	No bank sloughing, head cuts, significant deposition, or significant	No bank sloughing, head cuts, significant deposition, or significant	head cuts, significant deposition, or	No bank sloughin head cuts, significa deposition, d significant instabili
	Pebble Counts (400) in point bars and riffles	Pre-Construction/ Initial Design Value			in point bars and riffles	•	400 pebble count point bars and riffle
	Bankfull (or greater) Flow Events (Cumulative)		A minimum of three bankfull (or greater) flow events within five year monitoring period				
Hydrological/Stream Flow	Stream Flow Type (ephemeral, intermittent, perennial) as documented in JD		Consistent with JD	Consistent with JD	Consistent with JD	Consistent with JD	Consistent with JD
Habitat	RBP Scores	Predicted RBP score of Average or Excellent	Average - Excellent		Average - Excellent		Average - Exceller
Vegetation	RPM 3-gallon trees: stems per acre survivorship max # any species max % invasive woody species max # volunteer trees	"As-Duilt" Report	54 90% 25% 0 0	54 90% 25% 0 0	54 90% 25% 0 0	54 90% 25% 0	5 90 25
	Herbaceous Vegetation: percent ground cover max # any species max % invasive species	"As-Built" Report	70% 40% 10%	70% 40% 10%	70% 40% 10%	40%	70 40 10
	Maximum & Kudzu		0%	0%	0%	0%	C
	Species List (Scientific & Common Name, Wetland Status Indicator, Native vs. Non- Native vs. Invasive)	"As-Built" Report	Provide list by planting zone	Provide list by planting zone	Provide list by planting zone		Provide list by plantin
Biotic	Fish Index (KIBI for KY) Macroinvertebrate Index (MBI for KY)	Baseline Survey Values Baseline Survey Values	N/A N/A	≥ 31			≥ 5 ≥ 5

Compliance with the Mitigation Rule

Transition Issues

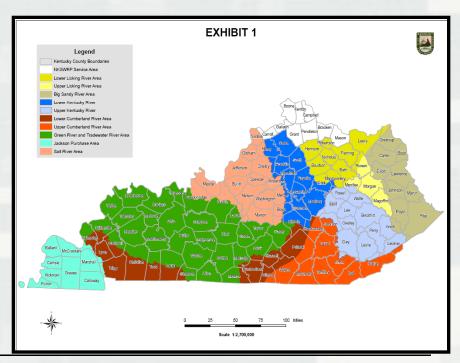


Compliance w/2008 Rule - Transition

- 7 Service Areas
- ~ 6 Digit HUCs
- Crosses ecoregions

- 10 Service Areas
- ~ 8+ Digit HUCs
- Separates ecoregions

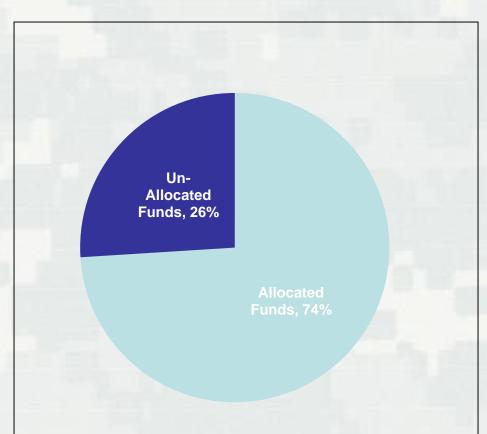


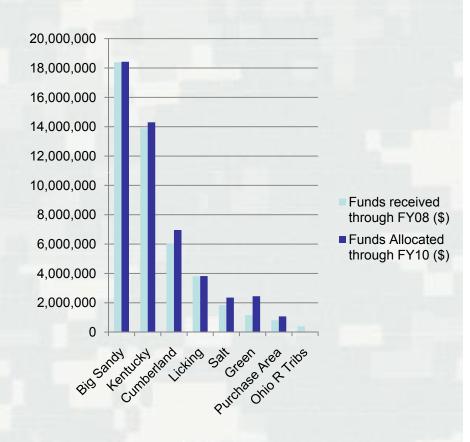


Off-Site Mitigation Options – KY ILF Program: Compliance w/2008 Rule – Transition

3 Yr Delivery

Allocation of Funds

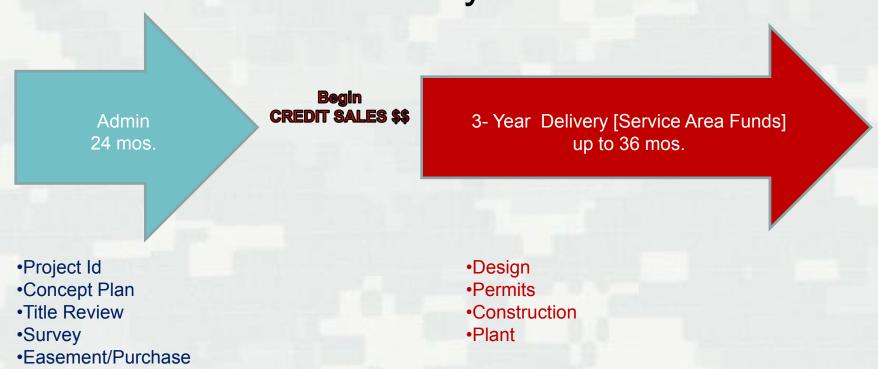






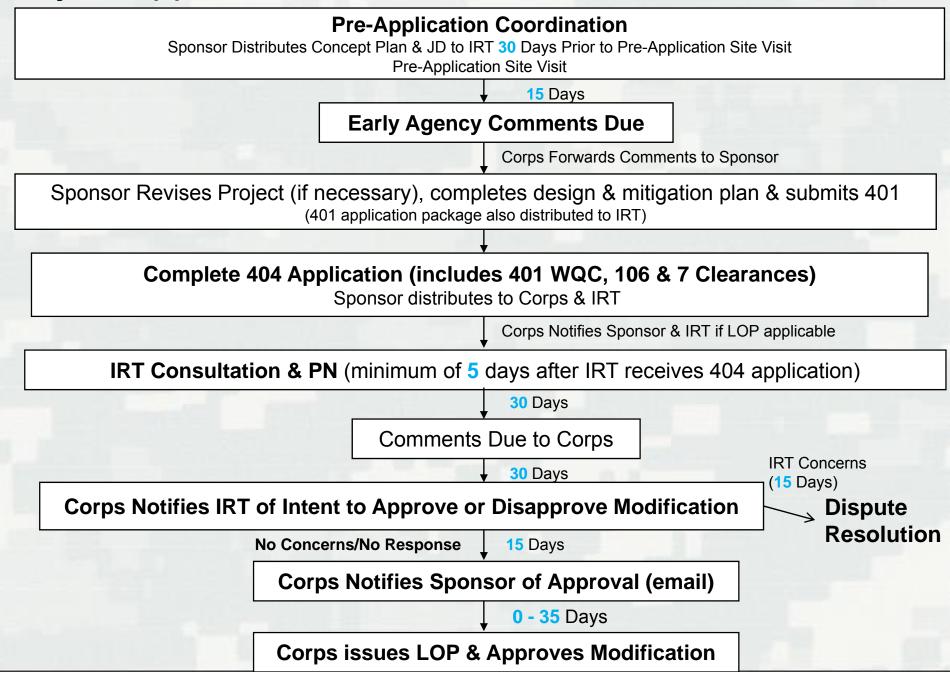
Off-Site Mitigation Options – KY ILF Program: Compliance w/2008 Rule – Transition







Project Approval Process



- History, Overview
- Compensation for Impacts in the Appalachian region
- Existing Challenges
- Compliance with the Mitigation Rule
 - New Elements
 - Transition Issues (3 Yr Delivery, Project Approval)



Questions?

patti.g.jarrett@usace.army.mil
http://www.lrl.usace.army.mil/

