#### Fireworks Exceptional Event

PM2.5 July 4, 2007 Rose Park

Photo from Olympus Cove looking west 22:11 Hrs MDT, July 4, 2007

Photos Furnished by: Meteorological Solutions Inc. Open Website.

### Purpose of Report

- Utah Division of Air Quality (UDAQ) is flagging PM2.5 data for removal from regulatory consideration
  - This is the follow-up documentation for the event that was flagged and described in AQS

### **Regulatory Process**

- Treatment of Data Influenced by Exceptional Events is covered in 40 CFR Parts 50 and 51.
- Guidance for the regulations can be found at 72 FR 55 March 22, 2007 13560-81.

### **Event Description**

- Date:
- Monitor: Rose Park
- 24 hour Avg.:
- AQS monitor #: 49-035-3010
- Monitor Location: UTM
  - Zone 12
  - Northing 4516479
  - Easting

July 4, 2007

78.1  $\mu$ g/m<sup>3</sup>

421455

4

### Event Description (Cont)

- The following slides will address each of the required elements of the exceptional events regulation regarding this data point.
- A weight of evidence will be provided that concludes this data should be removed from regulatory consideration.

#### Event Qualifies as an Exceptional Event

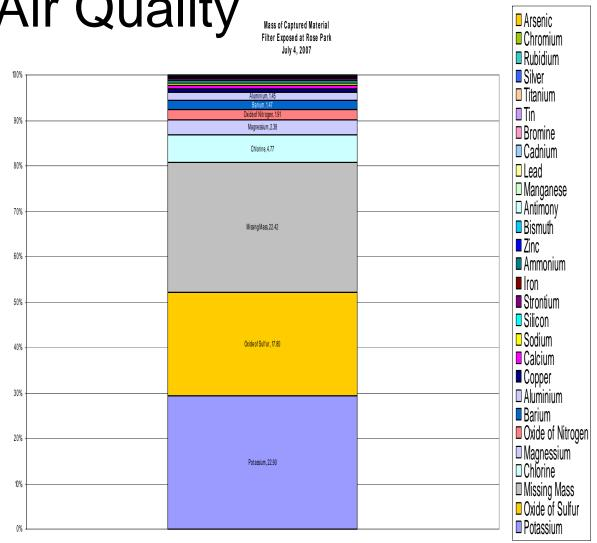
- This event is a fireworks event
- It is associated with cultural tradition as stated in the guidance.
  - It involves the use of fireworks
    - Includes municipal displays on various days surrounding the 4<sup>th</sup> of July, and
    - A general use of personal ground level fireworks on various days surrounding the 4<sup>th</sup> of July.





#### Emissions from Fireworks Affected Air Quality

- Clearest evidence comes from the filter analysis.
  - The chemical species found on the filter are characteristic of fireworks. (see slide 9 for more information).



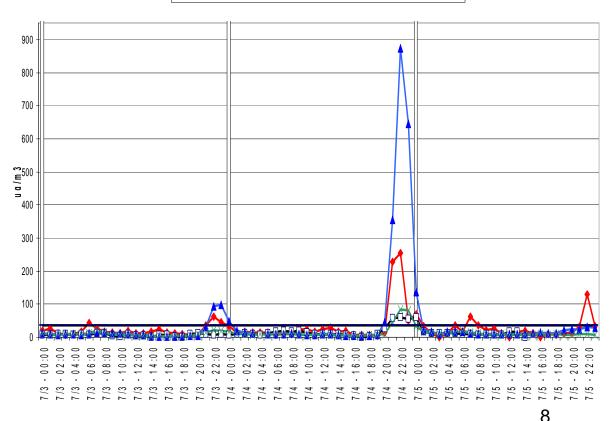
7

#### Emissions from Fireworks Affected Air Quality (Cont)

- Fireworks affected air quality throughout the Wasatch Front as shown in the adjacent graph.
  - PM2.5 hourly values show sudden impact which coincides with the onset of firework displays.
  - Values peak in conjunction with large firework display commonly presented at 10:00 pm.
  - Values peak at the same time on July 3 and 5, which may be due to personal ground level fireworks.

Wasatch Front PM2.5 Measured 1 Hr. Average Values July 3 to July 5, 2007


📖 🔶 Lindon 🖵 Hawthorne 📥 Ogden 💛 Logan 🚥 PM2.5 24 Hr Avg. Std



#### Clear and Causal Relationship Evidence that Emissions from Fireworks Impact Rose Park Monitor:

- Analysis of filter chemistry reveals significant quantities elements associated with fireworks.
  - The largest (over 75 %) quantities represent the components of black powder.
    - Carbon (included in the missing mass on Teflon filter)
    - Potassium Nitrate (Salt Peter)
    - Sulfur
  - Other elements are used for coloring (e.g. calcium, etc)
  - Trace elements
    - Rarely found in air samples.

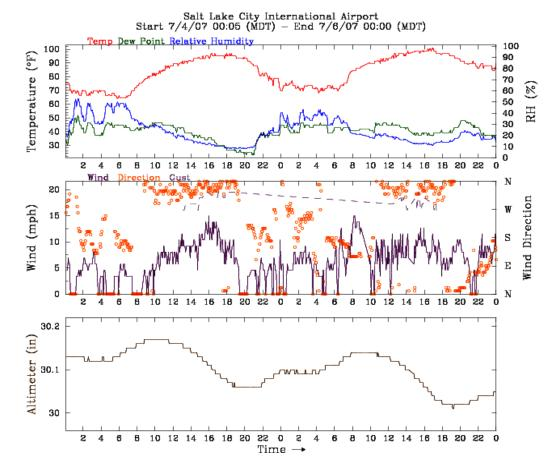
#### Clear and Causal Relationship Evidence that Emissions from Fireworks Impact Rose Park Monitor:



#### Clear and Causal Relationship (Cont) Evidence that Emissions from Fireworks Impacted the Rose Park Monitor:

Transport of emissions to the monitor comes from various firework displays throughout the Wasatch Front.

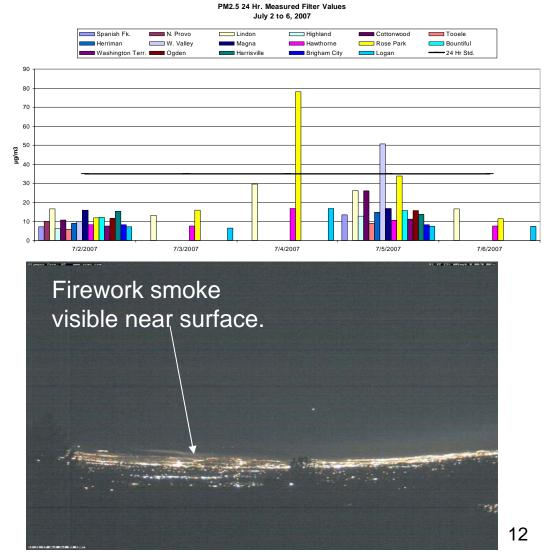
- Around 10 pm southerly light winds transported smoke entrained air mass from the urbanized center to the Rose Park monitor.
- Although there was no singular emission source identified, much the firework displays were located to the south of the Rose Park monitor.



#### Clear and Causal Relationship (Cont)

Regional scope of emission impact:

- Smoke from fireworks displays through out the Wasatch Front impacted many of the particulate monitors in the network.
  - PM2.5 values in the Wasatch Front were elevated from the Lindon monitor in Utah County to the Logan monitor in Cache County.
  - Visible observations of the Salt Lake Valley indicate regional impact in calm air.

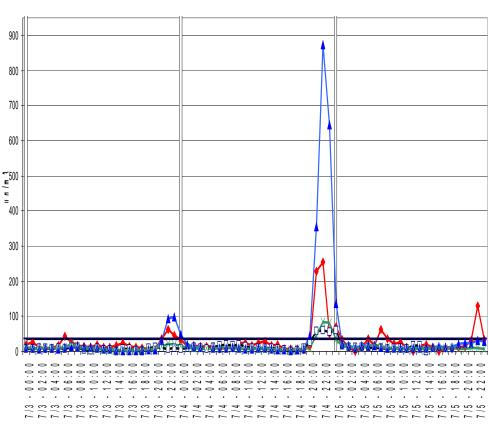


Wasatch Front

#### Clear and Causal Relationship (Cont)

## Relationship in time of emission impact:

- The impact from fireworks is observed to occur in the evening and night of July 4<sup>th</sup> and continues into the early morning of July 5<sup>th</sup>.
- Graphs of hourly values captured at monitoring sites in the Wasatch Front verify the timing of the impact all along the Wasatch Front.



PM2.5 Measured 1 Hr. Average Values July 3 to July 5, 2007


Wasatch Front

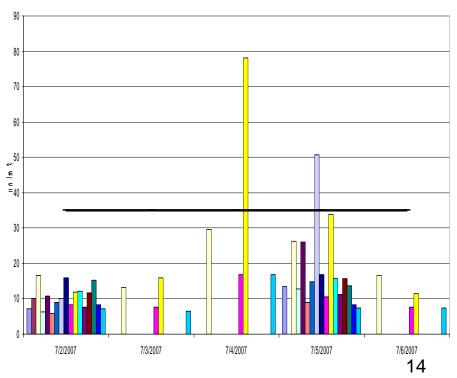
🗆 🔶 Lindon 🗝 Hawthorne 📥 Ogden 💛 Logan 🚥 PM2.5 24 Hr Avg. Std

#### Clear and Causal Relationship (Cont)

#### Relationship in time of emission impact:

- In years past residual smoke from fireworks has been observed to impact the 24-hour PM2.5 filter on the following day. This is what happened on July 5<sup>th</sup> at the West Valley monitor as the filter chemistry verifies.
  - The July 5<sup>th</sup> Value from West Valley and Rose Park monitors likely includes some carryover impact from the 4<sup>th</sup> during the early morning.
  - Had the West Valley monitored on the 4<sup>th</sup>, the value likely would have been higher than what was measured on the 5<sup>th</sup>.





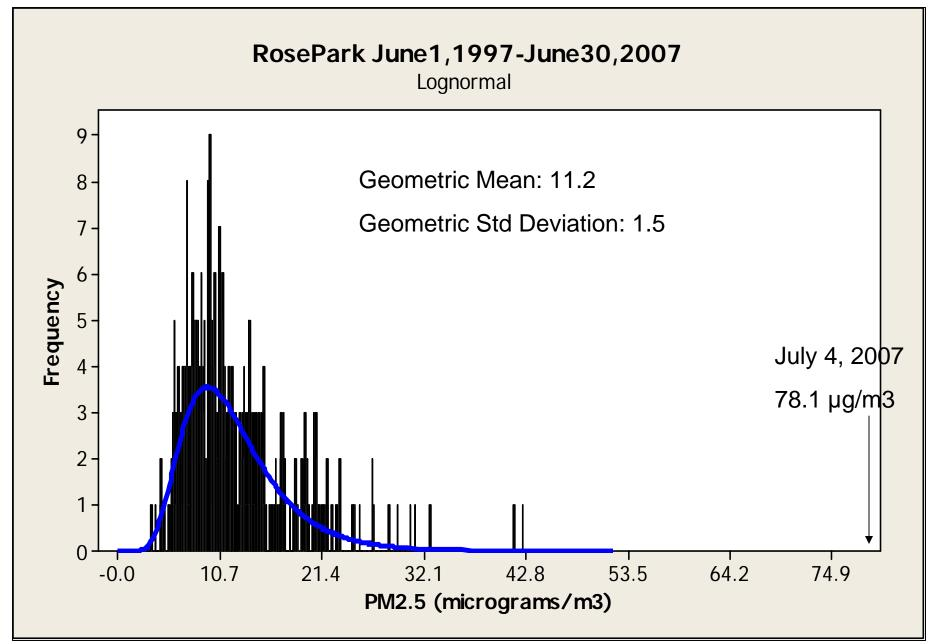
#### Concentration in Excess of Normal Fluctuations

- The geometric mean value could be used to describe a background concentration
- The geometric mean was calculated to be 11.2  $\mu$ g/m<sup>3</sup>.
  - Ten-years of historical data from Rose Park and North Salt Lake was used for the calculation.
  - All data points from June 1 through August 31 for the years 1998 through June 30, 2007 were included.
    - This is statistically characteristic of the summer air quality season.
- Normal historical fluctuation might be described as one standard deviation above or below the geometric mean. The upper bound of this fluctuation for the West Valley monitoring site would then be 12.7 µg/m<sup>3</sup>.

#### Concentration in Excess of Normal Fluctuations (Cont)

The measured concentration associated with this event is shown in the graph on the next slide.

- Clearly the measured concentration exceeds 12.7 µg/m<sup>3</sup>
- Because of the proximity to the newly established Rose Park monitor, we used data from the North Salt Lake monitor from June 1998 through June of 2007 to represent the Rose Park monitor. The Rose Park monitor was not operational until July 1, 2007. This was the highest summertime value ever recorded at either site.
- Data from the North Salt Lake (and the Rose Park) monitors shows that there have only been 2 days above the 24-hour NAAQS, these days were influenced by a high-wind event and fireworks. Summertime exceedances of the 24-hour NAAQS are therefore not seen in the normal variation of the North Salt Lake/Rose Park data.
- Guidance found at 72 FR 55 March 22, 2007 13560-81, says that a lesser amount of documentation would likely be necessary for "extremely high" concentrations (e.g. > 95th %ile) than for concentrations that were closer to "typical levels" (e.g. < 75th %ile.)</li>



#### No Exceedance or Violation "but for" the Event

- For the time period surrounding this event one might have expected a background concentration (geometric mean) of 11.2 µg/m<sup>3</sup>
  - Calculation of the geometric mean was already described in slide 15.
- This is well below the current 24-hour PM2.5 NAAQS standard.

#### No Exceedance or Violation "but for" the Event (Cont)

- Measured concentration associated with the event was 78.1 µg/m<sup>3</sup>.
- The difference between the measured concentration and the expected mean is 66.9 µg/m<sup>3</sup>.
- This difference could be considered the amount of impact from the event.

#### No Exceedance or Violation "but for" the Event (Cont)

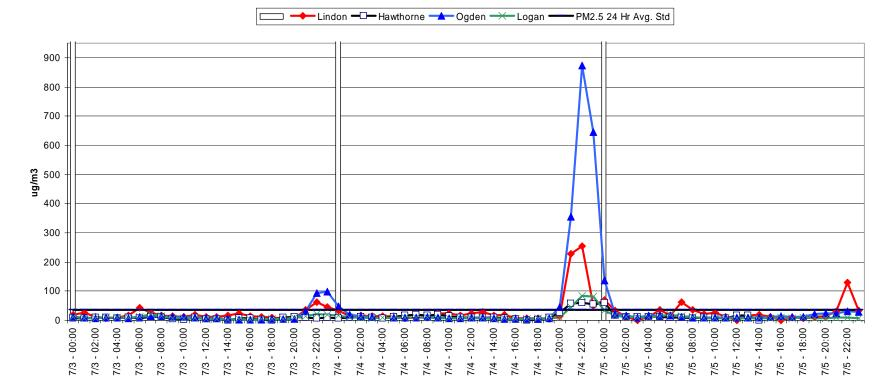
- However, to account for typical fluctuations we must subtract a representative amount.
  - Again, this might be described by one standard deviation above the mean.
  - In this case one standard deviation equates to 1.5  $\mu$ g/m<sup>3</sup>.
- Hence, the amount of concentration that would be attributable to the event using this approach is 65.4 µg/m<sup>3</sup>.

# No Exceedance or Violation "but for" the Event (Cont)

- Supporting evidence
- The chart on the next slide is of hourly monitoring data throughout the monitoring network.
  - Even though this data was not collected at the Rose Park monitor, temporal profile is most likely very similar.
  - Expect for the dramatic peak at the end of the day the PM2.5 values were very consistent.

## No Exceedance or Violation "but for" the Event (Cont)

Wasatch Front PM2.5 Measured 1 Hr. Average Values July 3 to July 5, 2007



# No Exceedance or Violation "but for" the Event (Cont)

- A closer look at the raw data reveals that
  - Except for emissions from fireworks during the hours between 8 pm to 2 am on the 3<sup>rd</sup>, 4<sup>th</sup>, and 5<sup>th</sup>
  - Concentration values were consistently below the 20 ugm3
  - Any hourly exception to these may indicate impact from localized use of fireworks.

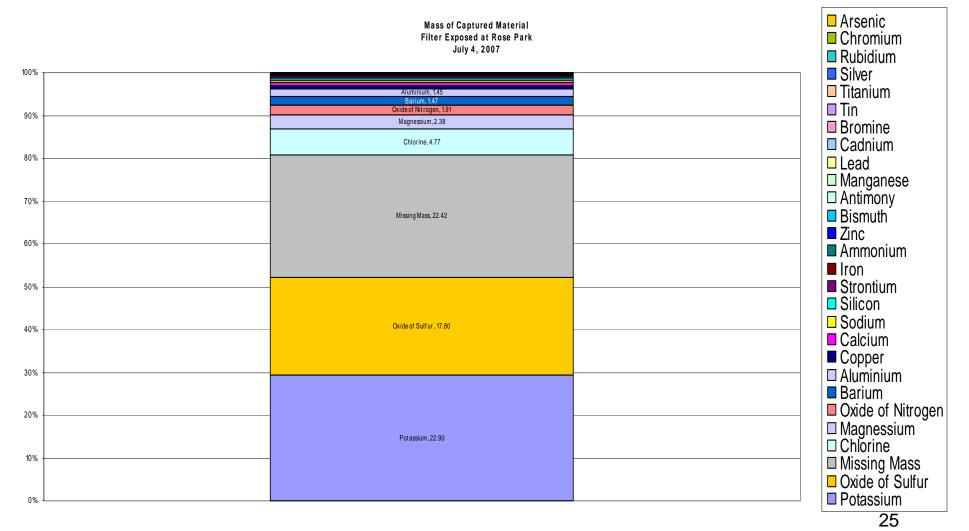
Date and Time	Lindon	Hawthorne	Ogden	Logan
7/3/07 20:00	7.1	13	5.9	9.5
7/3/07 21:00	36.4	8.5	32.1	13.4
7/3/07 22:00	63.3	7.6	92.4	21.3
7/3/07 23:00	45.6	9.9	99.1	19.9
7/4/07 0:00	34.6	7.7	46.8	16.9
7/4/07 1:00	14.4	8.5	18.6	10.3
7/4/07 2:00	16	12.2	14.7	9.6
7/4/07 3:00	13.8	8.9	11.6	7.1
7/4/07 4:00	13.9	7		8.6
7/4/07 5:00	13.6	12.6	10.5	7.2
7/4/07 6:00	7	16.8	10.4	8.8
7/4/07 7:00	9.3	19.8	9.3	8.8
7/4/07 8:00	10.3	17.9	11.2	10
7/4/07 9:00	23.3	18.4	8.6	8.1
7/4/07 10:00	24.2	15.1	6.3	7.5
7/4/07 11:00	17.5	9	8	6.9
7/4/07 12:00	23.5	8.5	8.5	8.3
7/4/07 13:00	29.8	8.4	9.5	7.4
7/4/07 14:00	17.7	10.5	6.9	5.9
7/4/07 15:00	19.9	6.3	5.8	7
7/4/07 16:00	7.1	4.1	3.9	5.8
7/4/07 17:00	6.4	1	4.1	5.8
7/4/07 18:00	7.4	2.8	3.9	6.7
7/4/07 19:00	5.3	10.3	6.3	8.3
7/4/07 20:00	14.1	26.6	45.1	10.6
7/4/07 21:00	229	56.5	354.5	44.7
7/4/07 22:00	255.4	60.3	873.9	84.9
7/4/07 23:00	51.5	56.2	644.3	81.4
7/5/07 0:00	69.6	60.9	137.1	34.7
7/5/07 1:00	34.4	17.6	21.7	17.5

23

## No Exceedance or Violation "but for" the Event (Cont)

- Analysis of filter chemistry reveals that 63.1 µg/m<sup>3</sup> is associated with chemicals commonly resulting from firework displays.
  - Carbon (included in the missing mass on Teflon filter)
  - Potassium Nitrate (Salt Peter)
  - Sulfur
- Trace elements were not included in the 63.1 µg/m<sup>3</sup> but also account for some of the measured value that is associated with fireworks.
- Speciated data from a nearby monitor (Bountiful) suggests that missing mass on a typical day in this season would be roughly 6.2 μg/m<sup>3</sup>
  - Estimated as: [(Elemental Carbon) + 1.4 X (Organic Carbon)]
- Assuming a typical filter would contain roughly 6.2 µg/m3 carbon compounds one could still attribute 56.9 µg/m<sup>3</sup> of this missing mass to the firework event.

#### No Exceedance or Violation "but for" the Event (Cont)



# No Exceedance or Violation "but for" the Event Summary

- Using the statistical approach discussed in slides 15-20 the concentration attributable to the event is 65.4 μg/m<sup>3</sup>.
- Using the filter analysis approach discussed in slides 24-25 the concentration attributable to the event is 56.9 µg/m<sup>3</sup>.
- In addition to other supporting evidence, both numerical approaches suggest that a sufficient concentration was attributed to the firework event and that the measured concentration would not have exceeded the PM2.5 24hour NAAQS but for the impact of emissions from fireworks!

### Mitigation of Event

State Action included:

- Providing a news release prior to July 4<sup>th</sup> that advised citizens of the potential health impacts of firework emissions.
  - Staff also participated in interviews with news media (both print and TV).
- Website that address emissions from fireworks was posted on the web before the event.
- This website covered the following items:
  - The health impacts of PM
  - The actions a person could take to minimize exposure to PM.



#### **Public Review and Comment**

- UDAQ established a 30day comment period from November 1, 2007 through December 1, 2007. No comments were received.
  - The announcement of the comment period was published in the Salt Lake Tribune and Deseret News on October 22, 2007. See the Affidavit of Publication to the right.

LD.# 87-0217663 PR CUSTOMER NAME AND AD	LOOF OF PUBLICATION	COUNT NUMBER	COPY DATE
UT ST DEPT OF ENV QUALITY, DIVISION OF AIR QUALITY PO BOX 144820 SALT LAKE CITY UT 84114	PANED DISANTA	1001399880	10/23/2007
1	NOV 9 2	1907	
	OF ENV QUALITY	fegerat typ	NOTICE Matterix (40 Code at the
		The first exc Garolity Store	Information (AD Code of house on allow horse to sugged each or vicine of house device (house) and the sugged device (house) and the sugged device (house) and the sugged of the sugged of the sugged house of the sugged of the sugged of the house of the hous
TELEPHONE	ADORDER# / INVC	DICE NUMBER	toppfioral events are un top that can offect all foly controllable or p malemented to official
8015364000	0000166276 /	NAACE Doo scenal pick by the Clean	eptional events are even ling and requirefory an Air Act the hot appropri
SC	HEDULE	Escaptional that is unlead may be age	events may be covied a bly is near of a partic to a setural event. Cha
Start 10/22/2007	End 10/22/2007	Far weath a first or the of the orthogonal of th	on electric in which have well conduct roles to the e o notural event count in , well firm, and to any
CUST	I, REF. NO.	from reals	ter the will office that a fory determinations on nitoring stations from me
DAQPN-00	8-07	Testural even	winds that the course of the in mean of a partie was natural event. The other is mean of a partie was a structure of the parties of the structure of the was a firm, and there is the the structure of the the structure of the the structure of the structure of structure of struc
C	APTION	Padevol regulation for the dorp being	tolken (40 CFR Perr 30, relevant flagged dete, g flagged, and s damp
NOTICE Feder	al regulations (40 Code of	mode tvoRti mode tvoRti revia voRti drv5 a the	Inform (40, CPR Perr 40, Informatin Fallagee deter- tion of the fallagee deter- tion Onice, the deter- tion of the fall of the the Onice, the Access of the fall of the the fall of the fall of the fall of the the fall of the fall of the fall of the the fall of the fall of the fall of the the fall of the fall of the fall of the the fall of the fall of the fall of the the fall of the fall of the fall of the the fall of the fall of the fall of the the fall of the fall of the fall of the the fall of the fall of the fall of the fall of the the fall of the fall of the fall of the fall of the the fall of the fall of the fall of the fall of the the fall of the fall of the fall of the fall of the fall of the the fall of the fall of the fall of the fall of the fall of the the fall of the fall of the fall of the fall of the fall of the fall of the fall of the fall of the fall of the fall of the the fall of the fall of the fall of the fall of the fall of the fall of the fall of the fall of the fall of the fa
	SIZE	Nummered to have been at	tribuled to exceptional a
77 Lines	2.00 COLUM	IN - State of the state	107 Page Fell Monday Monose Long Y Internation Compared States of the International States of the I
TIMES	RATE	Wold Fire 5 Up 11 2 (Due to Wold	timines) SCO Unitor Mersilor, 42. UR e Enkisionej
4		Fill2_3 (50) The document	To Wildhire treasion)
MISC. CHARGES	AD CHARC	JES Sevensel 1 sevensel 1 sevensel 1 sevensel 1 sevensel 1	and at the falls
		The defining ( Ear ar lot The Dec Weat in Soir (	to withfree required to develop a second second product of the public review and the public review and a first of the second of the following and the second second second a second second second second second second a second second second second second second second second second second a second
	TOTAL CO	NST Provide contract (301)	Giory commission with all stocks hower, Office of \$35-4412 (TDO 530-44
	263.72	The commant, bar 1, 2007 feat date will	period will dear or \$400 Connection patientices the accepted Comment ethoric mail to accuril d to:
AF	FIDAVIT OF PUBLICATION	morad by el	d to: Charal Herian Pro-
AS NEWSPAPER AGENCY CORPORATION LEGAL NOTICE Federal regulations (40 Code of was published by the Newspaper Adency NEWS, DAILY NEWSPAPERS PRINTE IN THE ENG UDBLISHED IN SALT LAKE CITY, SALT LAKE CO	BOOKER, I CERTIFY THAT THE FOR UT ST DEP CORPORATION, AGENT FOR THE LISH LANGUAGE WITH GENERA	LOF ENV QUALING THE SALT LAKE TRIBUNE A	ND DESERT
PUBLISHED ON Start 10/22/2007	End 10/22/2007	NO NO	TARY PUBLIC
SIGNATURE Servey Cray	t	Well Well	22 West 4200 South Jalley City, Utah 84 Commission Express January 16, 2010 THE OF UTAH
DATE 10/23/2007		Eline brel	Marto
10140/4007	MENT BUT A *PROOF OF PUBLIC	bugabaa	10 Coros

### Public Review and Comment (Cont)

 To aid in the public review and comment period, a website was developed to post the justification documentation for this event.

