


EPA Region 1 RLF Workshop June 5, 2012

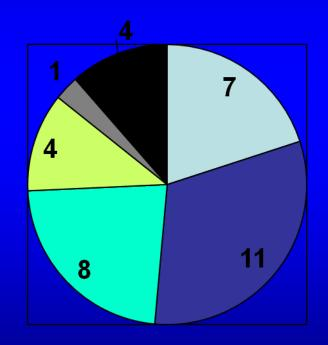


RLF 101
Measuring Success



Region 1 RLFs

- 43 Active RLF CAs
- 35 Recipients





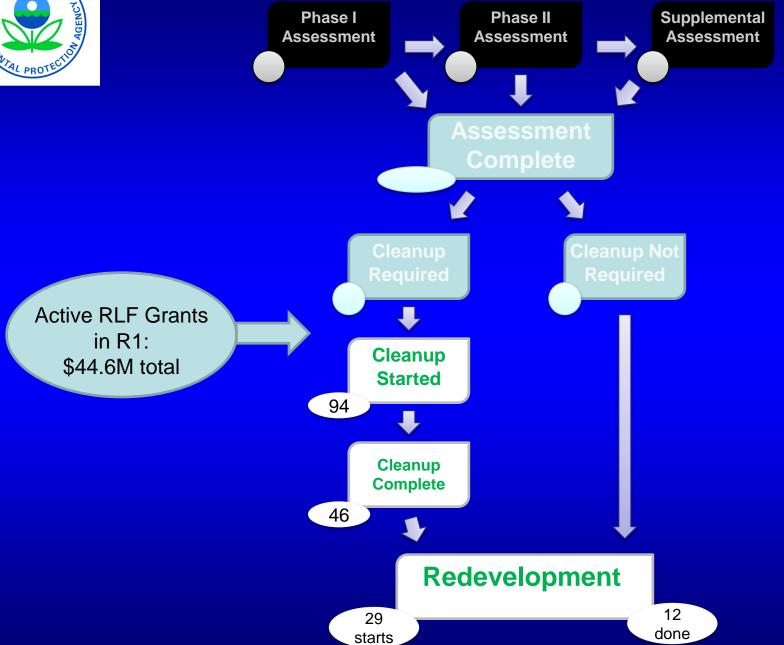


Region 1 RLF Accomplishments

All RLF grants to date (open and closed):

- 63 Properties with Cleanup Complete [26]
- 93 Acres Cleaned Up [52]
- 1369 Jobs Leveraged [426]
- \$220M Leveraged [\$105M]
 - * Data as of Oct 2010 shown in []







Who Needs to Use ACRES?

Everyone!

 All Grantees are required to use ACRES to input Property Profile Form data.





What Is ACRES?

- Web-based reporting tool tracks your RLF cleanup milestones, redevelopment info, jobs and dollars leveraged, and other key data.
- Eliminates paper Property Profile Forms and also help to achieve goals under Paperwork Reduction Act







When Do We Use ACRES?

- When Loan/Subgrant Agreement Is Issued
 - ✓ Associate property record to RLF
- When Cleanup Activities Begin
 - ✓ Cleanup planning (CRP, ABCA, QAPP, etc.)
 - Cleanup activities in the field
 - ✓ Coordinate reporting with cleanup grant (if any)





When Do We Use ACRES?

- Cleanup Completion
 - ✓ Completion date (definition)
 - ✓ Jobs and dollars leveraged (report only once)
 - ✓ Match dates to cleanup grant (if any)
- Post-Cleanup
 - ✓ Institutional controls
 - ✓ Redevelopment dates, jobs, and dollars





Why Do We Have ACRES?

The Government Performance and Results Act (GPRA) requires federal programs to demonstrate programmatic results for funding received and/or requested. As such, the success of each federal program hinges on its ability to produce verifiable results and outcomes.





Why Do We Have ACRES?

So what does this mean?.....

That in order to justify and continue funding the Brownfields program we have to collect and report data on our accomplishments





Did You hear Anything?







Data Organization in ACRES

- Each Cooperative Agreement is one record in ACRES
- A single property may be associated with more than one grant


RLF Loans/ Subgrants Cleanup Grant

57 Chestnut Street Frank's Automotive



Common RLF Issues with ACRES

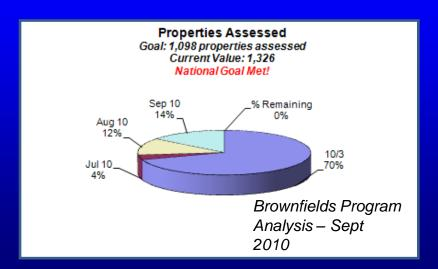
- ✓ Sites vs. properties
- ✓ Duplicate property records (esp. RLFs)
- ✓ Importance of dollars and jobs leveraged
- ✓ Matching dates with cleanup grant
- Cleanup completion date definition
- ✓ Double-reporting of leveraging info





How Does EPA Use ACRES?

- ✓ Analyze data across CAs to demonstrate and improve the success of the Brownfields Program
- ✓ Respond to Congressional inquiries, FOIA requests, ad hoc analysis requests, and budget-related queries
- ✓ Track and report Program goals and accomplishments
- Create communication and outreach materials



Glance – July 2010





Are My Data Publicly Available? Yes!

- Cooperative Agreement Information
 - ✓ Brownfields Grant Fact Sheet Search Tool
 - http://cfpub.epa.gov/bf_factsheets/index.cfm
- Property Data
 - ✓ Cleanups in My Community (CIMC)
 - http://www.epa.gov/cimc
- Brownfields Program data are highly visible therefore data quality is very important





How Can ACRES Help Me?

- Build your case locally
 - Show leveraged funds and increased tax base
 - Build public awareness/support for brownfields
- Write subsequent proposals
 - Programmatic Capabilities, Outputs and Outcomes, Leveraging
 - All funders, including EPA, like to see measurable results.
 - RLF Supplemental Funding Requests



Recent Enhancements

- Work Package Sharing
- Google Maps Function
- Ability to View All Leveraging Data during Data Entry
- ACRES Training / Webinars Are Back!

Coming Soon / PPF Revision:

- Additional Media
- Cost Share vs. Leveraging
- More Automation
- Quarterly Reporting??

