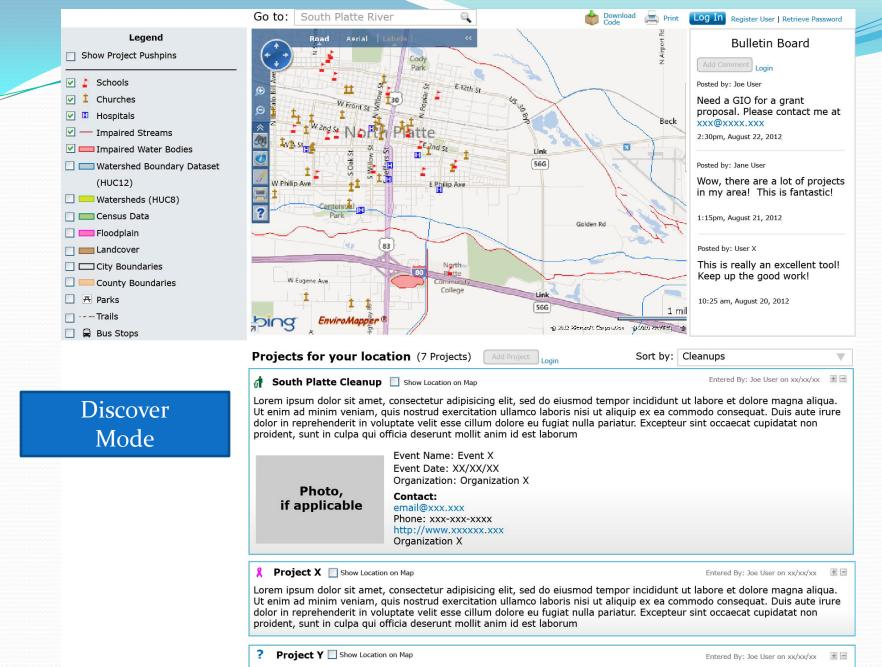
South Platte Geomapping Platform

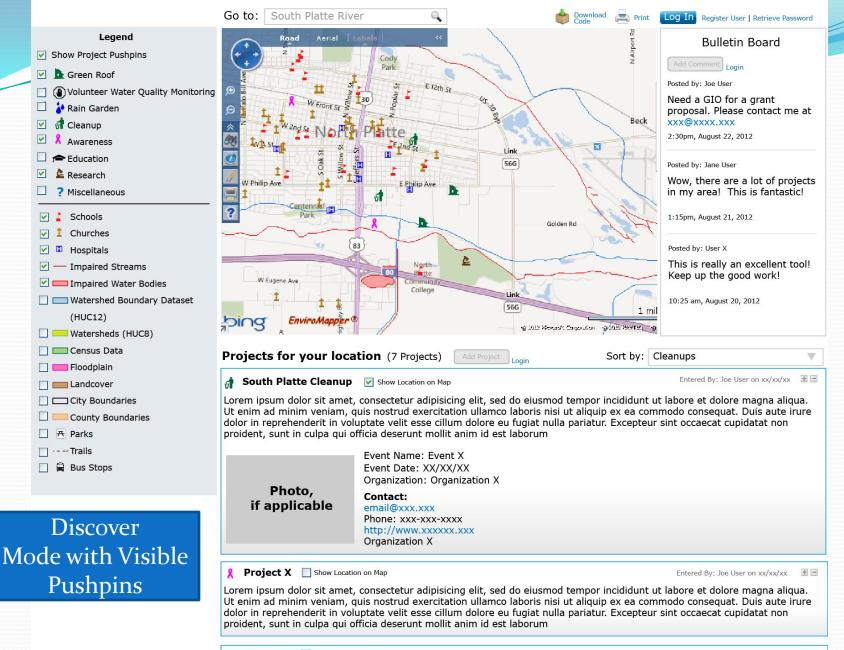
- Requested by partnership at first meeting
- Based on USGS Anacostia tool
- Funded by EPA through contract with SAIC
- 6 webinars with partners
- Presentation by SAIC at last partnership meeting
- Partners filled out spreadsheet on data layers
- Top data layers to be selected soon
- Several months to collect data from partner
- Creation of geomapping tool by May?

LOGIN to R8 Mapper

DISCOVER MODE	ADD MODE
Search for an view existing project data on an interactive map.	Add new projects or comments.
	User Name:
DISCOVER	
	Password:
	LOGIN



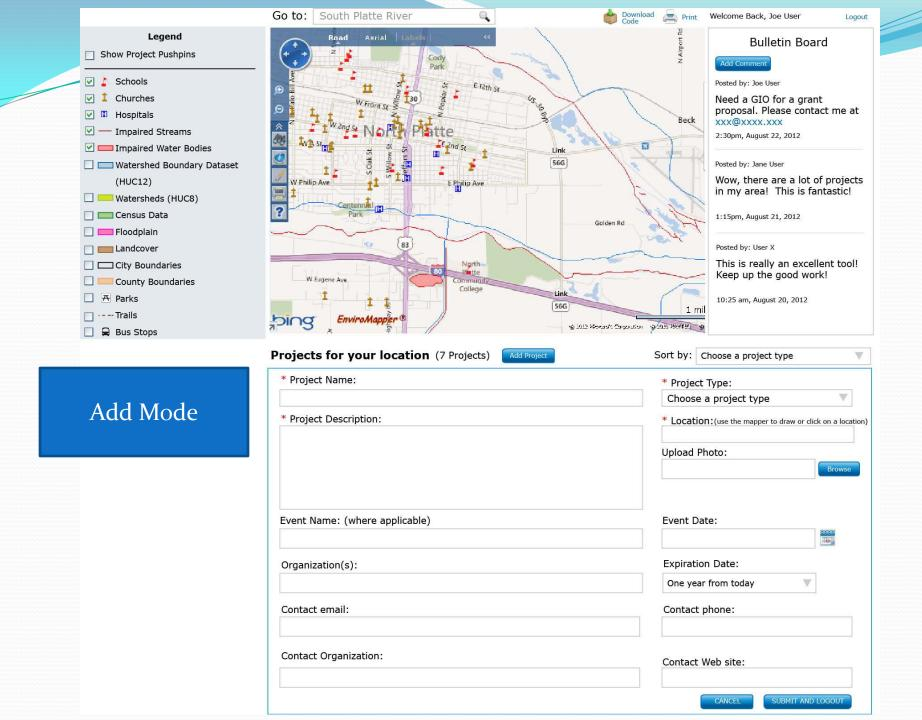
Lorem ipsum dolor sit amet, consectetur adipisicing elit, sed do eiusmod tempor incididunt ut labore et dolore magna aliqua. Ut enim ad minim veniam, quis nostrud exercitation ullamco laboris nisi ut aliquip ex ea commodo consequat. Duis aute irure dolor in reprehenderit in voluptate velit esse cillum dolore eu fugiat nulla pariatur. Excepteur sint occaecat cupidatat non proident, sunt in culpa qui officia deserunt mollit anim id est laborum



? Project Y 🗌 Show Location on Map

Entered By: Joe User on xx/xx/xx 🛛 🗄 🖃

Lorem ipsum dolor sit amet, consectetur adipisicing elit, sed do eiusmod tempor incididunt ut labore et dolore magna aliqua. Ut enim ad minim veniam, quis nostrud exercitation ullamco laboris nisi ut aliquip ex ea commodo consequat. Duis aute irure dolor in reprehenderit in voluptate velit esse cillum dolore eu fugiat nulla pariatur. Excepteur sint occaecat cupidatat non proident, sunt in culpa qui officia deserunt mollit anim id est laborum



Revised Project Categories

- water access, trails, recreation, parks, open space
- education, outreach, training, green jobs
- research and monitoring
- water quality improvements
- forest restoration/protection
- river/stream/wetlands restoration/conservation/flood protection
- green infrastructure/low impact development for stormwater
- trash cleanup and invasive species removal
- other projects

I Commit.....

- To provide projects and events data via the data entry interface as well as directly to SAIC to input on my behalf on a regular basis every two months over the course of the next two years.
- To participate in the Bulletin Board as needed but to include it as a means of collaboration in addition to my traditional means of collaborating.
- To collaborate in meetings during the next two years to suggest improvements to the tool.

Systems Mapping

- Systems mapping also requested by partnership at first meeting
- UW systems mapping project not funded
- SAIC does not have systems mapping expertise
- EPA Sustainability Coordinator, Cynthia Cody, has agreed to facilitate a systems mapping process for the partnership